APPLICATION FOR TAX DEED

Section 197.502, Florida Statutes

Application Number: 2300049

To: Tax Collector of ESCAMBIA COUNTY, Florida

I, ASSEMBLY TAX 36, LLC ASSEMBLY TAX 36 LLC FBO SEC PTY PO BOX 12225 NEWARK, NJ 07101-3411,

hold the listed tax certificate and hereby surrender the same to the Tax Collector and make tax deed application thereon:

Account Number	Certificate No.	Date	Legal Description
09-4687-000	2021/4216	06-01-2021	BEG AT SE COR OF NW 1/4 OF SEC W ALG S LI 1704 5/10 FT N 090 DEG RT 315 FT TO S R/W LI OF ORA DR E ALG R/W 557 5/10 FT N 90 DEG TO LEFT 275 FT 89 DEG 24 MIN E 1140 8/10 FT TO E LI OF NW 1/4 S ALG E LI 590 FT TO POB OR 2594 P 705 OR 7281 P 1762 LESS OR 2630 P 531 BROWN LESS OR 2843 P 729 BROWN

I agree to:

- pay any current taxes, if due and
- redeem all outstanding tax certificates plus interest not in my possession, and
- pay all delinquent and omitted taxes, plus interest covering the property.
- pay all Tax Collector's fees, property information report costs, Clerk of the Court costs, charges and fees, and Sheriff's costs, if applicable.

Attached is the tax sale certificate on which this application is based and all other certificates of the same legal description which are in my possession.

Electronic signature on file ASSEMBLY TAX 36, LLC ASSEMBLY TAX 36 LLC FBO SEC PTY PO BOX 12225 NEWARK, NJ 07101-3411

> 04-17-2023 Application Date

Applicant's signature

	Page 2 of				
Part 5: Clerk of Court Certified Amounts (Lines 8-14)					
8. Processing tax deed fee	•				
9. Certified or registered mail charge					
10. Clerk of Court advertising, notice for newspaper, and elec	tronic auction fees				
11. Recording fee for certificate of notice					
12. Sheriff's fees					
13. Interest (see Clerk of Court Instructions, page 2)					
14.	Total Paid (Lines 8-13)				
Plus one-half of the assessed value of homestead propert 15. F.S.	ly, if applicable under s. 197.502(6)(c),				
16. Statutory opening bid (total of Lines 7, 14, 15, and 16 if ap	pplicable)				
Sign here: Signature, Clerk of Court or Designee	Date of sale10/04/2023				
Tax Collector (complete Parts 1-4) art 2: Certificates Owned by Applicant and Filed with Tax Deed pplication	The tax collector's interest for redemption at the time of the tax deed application is a cost of redemption, which encompasses various percentages of interest on certificates and omitted or delinquent taxes under Section 197.502, F.S. This interest is calculated before the tax				
nter the Face Amount of Certificate in Column 3 and the Interest in olumn 4 for each certificate number. Add Columns 3 and 4 and enter e amount in Column 5.	Collector calculates the interest in Section 197.542, F.S. Attach certified statement of names and addresses of persons who mild				
art 3: Other Certificates Redeemed by Applicant (Other than ounty)	be notified before the sale of the property. Send this form and any required attachments to the Clerk of Court within 10 days after it is signed.				
otal. Add the amounts in Columns 3, 4 and 5	Clerk of Court (complete Part 5)				
rt 4: Tax Collector Certified Amounts (Lines 1-7)					
ne 1, enter the total of Part 2 plus the total of Part 3 above.	Line 13: Interest is calculated at the rate of 1.5 percent per month starting from the first day of the month after the month of certification of the first factors that for the starting from t				
tal Paid, Line 7: Add the amounts of Lines 1-6	Multiply the calculated rate by the total of Line 7 minus Line 6 plus				
be 6, Interest accrued by tax collector . Calculate the 1.5 percent erest accrued from the month after the date of application through the onth this form is certified to the clerk. Enter the amount to be certified the clerk on Line 6 . The interest calculated by the tax collector stops fore the interest calculated by the clerk begins. See Section 197.542, S., and Rule 12D-13.060(3), Florida Administrative Code.	Lines 8 through 12. Enter the amount on Line 13. t the Line 14: Enter the total of Lines 8-13. Complete Lines 15-18, if applicable.				
EG AT SE COR OF NW 1/4 OF SEC W ALG S LI 1704 5/10 FT I 10 FT N 90 DEG TO LEFT 275 FT 89 DEG 24 MIN E 1140 8/10 5 OR 7281 P 1762 LESS OR 2630 P 531 BROWN LESS OR 28	N 090 DEG RT 315 FT TO S R/W LI OF ORA DR E ALG R/W 53 FT TO E LI OF NW 1/4 S ALG E LI 590 FT TO POB OR 2594 P 843 P 729 BROWN				



CERTIFICATION OF TAX DEED APPLICATION

Sections 197.502 and 197.542, Florida Statutes

Part 1: Tax Deed		plication Info	rmation				102	3.48	
Applicant Name Applicant Address	ASSEMBLY TAX 36, LLC ASSEMBLY TAX 36 LLC FBO SEC PTY				Application date		Apr 17, 2023		
Property description	REED DONALD 854 GULF BEACH HWY PENSACOLA, FL 32507-3242			Certificate #		2021 / 4216			
	09-4 BEG 1704	1670 ORA DR 09-4687-000 BEG AT SE COR OF NW 1/4 OF SEC W ALG S LI 1704 5/10 FT N 090 DEG RT 315 FT TO S R/W LI OF ORA DR E A (Full legal attached.)		Date certificate issued		06/01/2021			
Part 2: Certificat	es O			d Filed w	ith Tax Deed .	Appli	cation		
Column 1 Certificate Numbe	r	Colum Date of Certifi			Column 3 ount of Certificate		Column 4 Interest	Column 5: Total (Column 3 + Column 4)	
# 2021/4216		06/01/2	021		798.86	39.94		· · · · · · · · · · · · · · · · · · ·	
# 2022/4543		06/01/2	022		811.43		40.57	852.00	
							→Part 2: Total*	1,690.80	
Part 3: Other Cer	tifica	tes Redeem	ed by Ap	plicant (C	Other than Co	unty)			
Column 1 Certificate Number	D	Column 2 ate of Other ertificate Sale	Colu Face A	imn 3 mount of ertificate	Column 4 Tax Collector's F		Column 5 Interest	Total (Column 3 + Column 4 + Column 5)	
							Part 3: Total*	0.00	
Part 4: Tax Colle									
1. Cost of all certif				and othe	r certificates rede (*T	emed otal of	by applicant Parts 2 + 3 above)	1,690.80	
2. Delinquent taxe			nt					0.00	
3. Current taxes pa			······································					910.56	
4. Property informa								200.00	
5. Tax deed applic								175.00	
6. Interest accrued	by ta	x collector und	er s.197.54	2, F.S. (se	e Tax Collector	Instru	ctions, page 2)	0.00	
7						Tota	I Paid (Lines 1-6)	2,976.36	
certify the above info ave been paid, and	ormati that th	ion is true and the property info	the tax cert rmation sta	tificates, in atement is	iterest, property i attached.	nform	ation report fee, and		
in here:	\sim						Escambia, Florida		
	ire, Tax	offector or Design	nee			Da	te <u>May 1st, 202</u> ;	3	

Send this certification to the Clerk of Court by 10 days after the date signed. See Instructions on Page 2



Chris Jones Escambia County Property Appraiser

Real Estate Search

Tangible Property Search

Sale List

Printer Friendly Version

🎙 Nav. Mode 💿 Account 🔿 Parcel ID 🛛 🕈

General Information			Assessments					
Parcel ID:	292531	240000000	Contraction of the second second	Year	Land Ir	nprv	Total	<u>Cap Val</u>
Account:	094687	000		2022	\$79,440	\$0	\$79 <i>,</i> 440	\$55,343
Owners:	REED D			2021	\$50,312	\$0	\$50,312	\$50,312
Mail:		LF BEACH HWY		2020	\$50,312	\$0	\$50,312	\$50,312
City		COLA, FL 32507-	3242		an a standard a standar			and the second
Situs:		RA DR 32506			ľ	Disclaime	er	
Use Code:	NON-AC	g acreage 🔑			T-			
Taxing Authority:	COUNT	Y MSTU				x Estima		
Tax Inquiry:		ax Inquiry Winde	formed to a second of a survey of the second of the second	Fil	e for New Hon	nestead E	exemption (Online
		f Scott Lunsford						
	ounty Tax Colle	ector						
Sales Data				2022 Ce	ertified Roll Exem	ptions	an an tan ta	
Sale Date	Book Page	Value Type	Official Records (New Window)	None			and a state of the second	n an thair an thair an thair a start an thair a start an thair a start an thair a start and that a start a star
01/05/201	5 7281 1762	\$100 OT	Ľò	H	escription			δ
08/1988	2594 705	\$9,000 WD	Ē	BEG AT	SE COR OF NW 1/	4 OF SEC V	N ALG S LI 170	04 5/10
01/1971	523 511	\$10,000 WD	Ē		0 DEG RT 315 FT ⁻ 7 5/10	10 S R/W L	I OF ORA DR	E ALG
1 .		urtesy of Pam C			· - / - - · · ·			
Escambia Co	ounty Clerk of	the Circuit Cour		Extra Fe	atures			į
Comptroller				None	and the second se	an ann aine a' Arraig	and a subsection of the subsec	
Parcel Infor	mation						Launch Inter	ractive Map
Section								
Map Id:					1140.8			
<u>29-25-31-1</u>	- 575							
Approx.								
Acreage:								
15.3748								
Zoned: P								
Evacuation								
& Flood Information								
<u>Open</u>								
Report				1289.6				
				1703.8				
F	7							
<u>ه ا</u>	View Flor	<u>ida Department</u>	of Environmental	Protectio	n(DEP) Data			
			Buil	dings				l
			Im	ages				

The primary use of the assessment data is for the preparation of the current year tax roll. No responsibility or liability is assumed for inaccuracies or errors.

Last Updated:05/03/2023 (tc.6797)

Pam Childers CLERK OF THE CIRCUIT COURT ESCAMBIA COUNTY FLORIDA INST# 2023036299 5/8/2023 12:00 PM OFF REC BK: 8973 PG: 1215 Doc Type: TDN

NOTICE OF APPLICATION FOR TAX DEED

NOTICE IS HEREBY GIVEN, That ASSEMBLY TAX 36 LLC holder of Tax Certificate No. 04216, issued the 1st day of June, A.D., 2021 has filed same in my office and has made application for a tax deed to be issued thereon. Said certificate embraces the following described property in the County of Escambia, State of Florida, to wit:

BEG AT SE COR OF NW 1/4 OF SEC W ALG S LI 1704 5/10 FT N 090 DEG RT 315 FT TO S R/W LI OF ORA DR E ALG R/W 557 5/10 FT N 90 DEG TO LEFT 275 FT 89 DEG 24 MIN E 1140 8/10 FT TO E LI OF NW 1/4 S ALG E LI 590 FT TO POB OR 2594 P 705 OR 7281 P 1762 LESS OR 2630 P 531 BROWN LESS OR 2843 P 729 BROWN

SECTION 29, TOWNSHIP 2 S, RANGE 31 W

TAX ACCOUNT NUMBER 094687000 (1023-48)

The assessment of the said property under the said certificate issued was in the name of

DONALD REED

Unless said certificate shall be redeemed according to law, the property described therein will be sold to the highest bidder at public auction at 9:00 A.M. on the **first** Wednesday in the month of October, which is the **4th day of October 2023.**


Dated this 5th day of May 2023.

In accordance with the AMERICANS WITH DISABILITIES ACT, if you are a person with a disability who needs special accommodation in order to participate in this proceeding you are entitled to the provision of certain assistance. Please contact Emily Hogg not later than seven days prior to the proceeding at Escambia County Government Complex, 221 Palafox Place Ste 110, Pensacola FL 32502. Telephone: 850-595-3793.



PAM CHILDERS CLERK OF THE CIRCUIT COURT ESCAMBIA COUNTY, FLORIDA

By: Emily Hogg Deputy Clerk



PROPERTY INFORMATION REPORT

3050 Concho Drive, Pensacola, Florida 32507 | Phone: 850-466-3077

THE ATTACHED REPORT IS ISSUED TO:

SCOTT LUNSFORD, ESCAMBIA COUNTY TAX COLLECTOR

 TAX ACCOUNT #:
 09-4687-000
 CERTIFICATE #:
 2021-4216

THIS REPORT IS NOT TITLE INSURANCE. THE LIABILITY FOR ERRORS OR OMISSIONS IN THIS REPORT IS LIMITED TO THE PERSON(S) EXPRESSLY IDENTIFIED BY NAME IN THE PROPERTY INFORMATION REPORT AS THE RECIPIENT(S) OF THE PROPERTY INFORMATION REPORT.

The attached Report prepared in accordance with the instructions given by the user named above includes a listing of the owner(s) of record of the land described herein together with current and delinquent ad valorem tax information and a listing and copies of all open or unsatisfied leases, mortgages, judgments and encumbrances recorded in the Official Record Books of Escambia County, Florida that appear to encumber the title to said land as listed on page 2 herein. It is the responsibility of the party named above to verify receipt of each document listed. If a copy of any document listed is not received, the office issuing this Report must be contacted immediately.

This Report is subject to: Current year taxes; taxes and assessments due now or in subsequent years; oil, gas, and mineral or any subsurface rights of any kind or nature; easements, restrictions and covenants of record; encroachments, overlaps, boundary line disputes, and any other matters that would be disclosed by an accurate survey and inspection of the premises.

This Report does not insure or guarantee the validity or sufficiency of any document attached, nor is it to be considered a title insurance policy, an opinion of title, a guarantee of title, or as any other form of guarantee or warranty of title.

Use of the term "Report" herein refers to the Property Information Report and the documents attached hereto.

Period Searched: July 19, 2003 to and including July 19, 2023 Abstractor: Vicki Campbell

BY

Michael A. Campbell, As President Dated: July 21, 2023

PROPERTY INFORMATION REPORT CONTINUATION PAGE

July 21, 2023 Tax Account #: **09-4687-000**

1. The Grantee(s) of the last deed(s) of record is/are: **DONALD REED**

By Virtue of Warranty Deed recorded 8/24/1988 in OR 2594/705 and Death Certificate recorded 01/05/2015 - OR 7281/1762

- 2. The land covered by this Report is: See Attached Exhibit "A"
- **3.** The following unsatisfied mortgages, liens, and judgments affecting the land covered by this Report appear of record:
 - a. MSBU Lien in favor of Escambia County recorded 10/06/1998 OR 4318/1819
 - b. MSBU Lien in favor of Escambia County recorded 08/26/1999 OR 4459/486
 - c. Judgment in favor of Asset Acceptance LLC recorded 10/28/2004 OR 5514/1719
- 4. Taxes:

Taxes for the year(s) 2020-2022 are delinquent. Tax Account #: 09-4687-000 Assessed Value: \$55,343.00 Exemptions: NONE

5. We find the following HOA names in our search (if a condominium, the condo docs book and page are included for your review): **NONE**

Payment of any special liens/assessments imposed by City, County, and/or State.

Note: Escambia County and/or local municipalities may impose special liens/assessments. These liens/assessments are not discovered in a title search or shown above. These special assessments typically create a lien on real property. The entity that governs subject property must be contacted to verify payment status.

PERDIDO TITLE & ABSTRACT, INC. PROPERTY INFORMATION REPORT

3050 Concho Drive, Pensacola, Florida 32507 | Phone 850-466-3077

Scott Lunsford Escambia County Tax Collector P.O. Box 1312 Pensacola, FL 32591

CERTIFICATION: TITLE SEARCH FOR TDA

TAX DEED SALE DA	ATE: OCT 4, 2023
TAX ACCOUNT #:	09-4687-000
CERTIFICATE #:	2021-4216

In compliance with Section 197.522, Florida Statutes, the following is a list of names and addresses of those persons, firms, and/or agencies having legal interest in or claim against the above-described property. The above-referenced tax sale certificate is being submitted as proper notification of tax deed sale.

YES NO □ ⊠ □ □

Notify City of Pensacola, P.O. Box 12910, 32521 Notify Escambia County, 190 Governmental Center, 32502 Homestead for <u>2022</u> tax year.

DONALD REED 854 GULF BEACH HWY PENSACOLA, FL 32507-3242

Certified and delivered to Escambia County Tax Collector, this 21st day of July, 2023.

PERDIDO TITLE & ABSTRACT, INC.

MALLER

BY: Michael A. Campbell, As It's President

NOTE: The above listed addresses are based upon current information available, but addresses are not guaranteed to be true or correct.

PROPERTY INFORMATION REPORT

July 21, 2023 Tax Account #:09-4687-000

LEGAL DESCRIPTION EXHIBIT "A"

BEG AT SE COR OF NW 1/4 OF SEC W ALG S LI 1704 5/10 FT N 090 DEG RT 315 FT TO S R/W LI OF ORA DR E ALG R/W 557 5/10 FT N 90 DEG TO LEFT 275 FT 89 DEG 24 MIN E 1140 8/10 FT TO E LI OF NW 1/4 S ALG E LI 590 FT TO POB OR 2594 P 705 OR 7281 P 1762 LESS OR 2630 P 531 BROWN LESS OR 2843 P 729 BROWN

SECTION 29, TOWNSHIP 2 S, RANGE 31 W

TAX ACCOUNT NUMBER 09-4687-000(1023-48)

ABSTRACTOR'S NOTE: WE CAN NOT CERTIFY LEGAL AS WRITTEN ON TAX ROLL WITHOUT A CURRENT SURVEY.

	OR 2594/705
	enterna service service service γ(Up)
2	Service Party of the service of the
Sinte of Florida Exemitika County WARRANT	TY DEED
Enoto All Men by These Presents: That we. Floyd Bushard and Wire.	L. Jackson and Andrey W. Jackson,
for and in consideration of Tam Dollars and other good and y	slushle considerations
the receipt whereof is hereby acknowledged, do bargain, sell, convey and	DOLLARS
China Reed: Husband and Mile.	
that heirs, executors, administrators and assigns situate, lying and being in the Coun	a, forever, the following described real property,
to wit: Beginning at the Southeast corner of the Borth South, Range 31 West, Becambia County, Florida, thence We Northwest 1/4 for a distance of 1704.5 feet, thence Borth	meet 1/4, of Section 29, formally the set along the South ling of said a deflecting angle of 90° 00' to the meet line Ore Drive. thence East
along said right-of-way line deflecting angle of 90 00 537.5 fast, thence North along said right-of-way line def left for is distance of 275.0 feet, thence East/deflecting	Tooting angle of 90° CO' to the rangle 90° CO' to the right for a to 1/4, thence South along said
Morthwest 1/4 for a distance of 590.0 feet mure or less t	to the point of beginning.

時代 이 가장님께서 가지 않는 것은 것이 같아. 이 가지 않는 것이 있는 것이 있는 것이 가지 않는 것이 있는 것이 없는 것 않 않이 않	87 8		. 4
ns ms 49.50		676	ഇ. ്
9 34.88			CTI
DATE		see.	59 -
Dr A ROWERS, COMPRIMINATING			on in
BY. (A. 159-2043328-27-01		-28	11.
CERT RIG. #59-20455404		288	#1 2
	665		*****

Together with all and singular the tenements, hereditaments and appurtenances thereto belonging or in anywise appletaining, free from all exemptions and right of homestead.

well seized of an indefeasable .covenant....that... And_ estate in fee simple in the said property, and ha good right to convey the same; that it is free of lien or encumheirs, executors and soministrators, the said grantee a that heirs. brance, and that Mos our executors, administrators and assigns, in the quiet and pesceable possession and enjoyment thereof, against all persons lawfully claiming the same, shall and will forever upprant and defend.

TH have hereunto set OUR hand 5 and seal. IN WITNESS WHEREOF A.D. 1981 SEPTEMBER day of. (SEAL) in the presence of Signed, a (SEAL) (SEAL) (SEAL) (SEAL) 115444 State of Morida 1 t_{b} Texambia County Before the subscriber personally appeared AUDREY u. L. JACKSON -404 A and...

in and who executed the foregoing instrument and acknowledged that ... The y executed the same for the uses and purposes thereiniset forth.

474 いだりをれ 19.81 Given under my hand and official seal this.

This instrument was prepared by: Floy L F free

Jerda F10.32.507 pensacola

Notary Public Notary Public, State of Florida at Large My Commission Expires Oct. 7, 1984 My commission expires

LESS AND EXCEPT DEED 5.00+1.00 RBOYZK (1PC tate of Florida 8.77.4.2. WARRANTY DEED Escambia County Know All Men by These Presents: That ____ Donald Reed & China Reed for and in consideration of \$10.00 and other valuable considerations the receipt whereof is hereby acknowledged, do bargain, sell, convey and grant unto Arthur L. Brown, a single man 48 1)mon Anne. QA [heirs, executors, administrators and assigns, forever, the following described real situate, lying and being in the State of Florida County of Escambia to-wit: Commence at the Southeast corner of the Northwest 1/4 of Section 29, Township 2 South, Range 31 West, Escambia County, Florida; thence West along the South line of said Northwest 1/4 for a distance of 1427.90 feet for the point of beginning; thence continue West along the South line of said Northwest 1/4 for 138.30 feet; thence North-deflecting 90°00'00" to the right a distance of 315.00 feet to the South right of way line of Ora Drive (66'r/w); thence East along said South right of way line deflecting 90°00'00" to the right a distance of 138.30 feet; thence South deflecting 90°00'00" to the right a distance of 315.00 feet to the South line of said Northwest 1/4 and the point of beginning. Containing 1.00 acre more or less. D.S. PD CATE FLOWERS, COMPTROLLER CERT. REG. #59-2043328-27-01 Together with all and singular the tenements, hereditaments and appurtenances thereto belonging or in anywise appertaining, free from all exemptions and right of homestead. And hereby covenant that they estate in fee simple in the said property, and have a good right to convey the same; that it is free of lien or encumwell seized of an indefeasable brance, and that their, heirs, executors and administrators, the said grantee..... executors, administrators and assigns, in the quiet and peaceable possession and enjoyment thereof, against all persons his lawfully claiming the same, shall and will forever warrant and defend. IN WITNESS WHEREOF, we have hereunto set our 25thhand S and seal S October davist A. D. 19. 88 ealed and delivered in the presence of (SEAL) (SEAL) State of Florida Escambia County Before the subscriber personally appeared. Donald Reed China Reed , and his wife, known to me, and known to me to be the individual.S__described by said nameS___in and who executed the foregoing instrument and acknowledged that the Y executed the same for the uses and purposes therein set forth. Given under my hand and official seal this.25th. October 1988 This instrument was prepared by: Claudette Rich Notary Pyblic 20,1989 BB_Realty_P_O_Box37044 My commission expires Larg. Address Pensacola, Fl. 32506 1 ARRENDO

) •	LESS AND	EXCEPT DEED		SR 8807	2843n '	729	
					Form 140		
	t Citt	- 11	1	MAYES	PRINTING CO.	ĺ	
State	of Florida (-			ACOLA, FLA.		
Æsca	mbia County		RANTY DI		t.		
Know 2	All Men by Thes	e Presents: That	Donald Reed, Sr. Husband S W	<u>S China P. Reed</u> Vife	i ,		
for and in	consideration of \$10	.00 and other valu		15	DOLLAR	-	
the receipt	whereof is hereby acknow	wledged, do bargain, sell,				-	
	Arthur L. Brown,	a single man ensacola, Florida	32506	·····		-	歷
V		- aqueia, Fiorida					
situate, lyi	ng and being in the	executors, administrators			real propert Floride	у, ~~	
to-wit:		outheast corner of		4 of Section 29.			
the Sout	p 2 South, Ranga 31 th line of said Nor	West, Escambia Co thwest 1/4 For a c	bunty, Florida; the distance of 1289.60	ence West_along. D feet fog the		Ŀ	
	f beginning; thence					>	
	138.30 feet; thend 00 feet to the Sout					.	
East al	ong said South righ	nt of way line defl	lecting 90°00'00"	to the right a		7	
	e of 135.30 feet; t e of 315.00 feet to		-		-	7	
	nning. Containing 1	1.00 acre more or 1		1 ig		>	
,	Commence at the S	AND Southeast corner of	the Northwest 1/	4 of Section 29.			
	p 2 South, Range 31	1 West, Escambia Co	ounty, Florida; th	ence West along	the	· · ·	
	ine of said Northwe ng; thence continue					5. 4	6
138.30	feet; thence North	deflecting 90°00'u	JO" to the right a	distance of 315	.00		
feet to	the South right of	" way line of Ora [Drive (6E'R/W);	thence East alor	g	· ·	
		fiention on noine					1000
said So feet; t	buth right of why de chance South deflect	ting 90°00'00" to 1	" to the right a d the right a distan	listance of 138.3 ce of 315.00 fee	0 st.to the		
said So feet; t South 1	outh right of any de chance South deflect line of said Northwe	ting 90°00'00" to 1 st 1/4 and the po:	" to the right a d the right a distan int of beginning.	listance of 138.3 ce of 315.00 fea Containing 1.00	0 t.to the acre more		
said So feet; t South 1 Together	with right of any de chance South deflect line of said Northwe with all and singular the	ting 90°00'00" to the post 1/4 and the post tenements, hereditamen	" to the right a d the right a disten int of beginning.	listance of 138.3 ce of 315.00 fea Containing 1.00	0 t.to the acre more		
said So feet; t South 1 Together taining, fr An	buth right of why de cherce South deflect line of said Northwe with all and singular the ree from all exemptions a ad <u>they</u> covenant.	ting 90°00'00" to the post 1/4 and the post the post the post tenements, hereditamen and right of homestead.	" to the right a distant the right a distant int of beginning. Is and appurtenances th	listance of 138. ce of 315.00 fee Containing 1.00 ereto belonging or in	O acre more anywise appo an indefeasal	er-	
said So feet; t South 1 Together taining, fr An	buth right of why de cherce South deflect line of said Northwe with all and singular the ree from all exemptions a	ting 90°00'00" to the post 1/4 and the post the post the post tenements, hereditamen and right of homestead.	" to the right a distant the right a distant int of beginning. Is and appurtenances th	listance of 138.3 ce of 315.00 fee Containing 1.00 ereto belonging or in 	0 acre more anywise appo an indefeasa lien or encu	er-	
said So feet; t South 1 Together taining, fr An estate in f brance, an	buth right of Nov de cherce South deflect line of said Northwe with all and singular the ree from all exemptions as ad <u>they</u> covenant. fee simple in the said prop and that their	Ling 90°00'00" to a est 1/4 and the po- tenements, hereditamen nd right of homestead. <u>that they</u> erty, and have a good heirs, executors and admini-	" to the right a distant the right a distant int of beginning. Is and appurtenances the d right to convey the sa nistrators, the said grant	listance of 138. the of 315.00 fee Containing 1.00 ereto belonging or in 	0 acre more anywise appo an indefeasa lien or encu <u>his</u> hei	er- ble m- irs,	
said So feet; t South 1 Together taining, fo An estate in f brance, an exect*ors,	buth right of why de chance South deflect line of said Northwe with all and singular the ree from all exemptions a nd <u>they</u> covenant fee simple in the said prop	ting 90°00'00" to a est 1/4 and the po- tenements, hereditamen nd right of homestead. <u>that they</u> erty, and have a good heirs, executors and admin ms, in the quiet and pea	" to the right a distant the right a distant int of beginning. Is and appurtenances the dright to convey the sat nistrators, the said grant ceable possession and end	listance of 138. the of 315.00 fee Containing 1.00 ereto belonging or in 	0 acre more anywise appo an indefeasa lien or encu <u>his</u> hei	er- ble m- irs,	
said So feet; t South 1 Together taining, fr An estate in f brance, ar exections, lawfully o	buth right of Nov de thence South deflect line of said Northwe with all and singular the ree from all exemptions a d <u>they</u> covenant fee simple in the said prop and that their f , administrators and assig claiming the same, shall as	Ling 90°00'00" to a ast 1/4 and the po- ast 1/4 and the po- tenements, hereditamen nd right of honestead. <u>that they</u> herty, and have a good heirs, executors and admi- ring, in the quiet and pea and will forever warrant	" to the right a distant the right a distant int of beginning. Is and appurtenances the d right to convey the sa nistrators, the said grant ceable possession and et and defend.	listance of 138. the of 315.00 fee Containing 1.00 ereto belonging or in 	0 acre more anywise appu an indefeasa lien or encu his hei	er- ble m- irs,	
said So feet; t South 1 Together taining, fr An estate in f brance, ar executors, lawfully o IN	buth right of why de thence South deflect line of said Northwe with all and singular the ree from all exemptions ar ad <u>they</u> covenant. fee simple in the said prop nd that <u>their</u> if , administrators and assig claiming the same, shall ar I WITNESS WHEREO	Ling 90°00'00" to a ast 1/4 and the po- ast 1/4 and the po- tenements, hereditamen nd right of homestead. <u>that they</u> herty, and have a good heirs, executors and admin and will forever warrant of	" to the right a distant the right a distant int of beginning. Is and appurtenances the d right to convey the sa nistrators, the said grant ceable possession and er and defend. reunto set <u>pur</u> han	listance of 138. the of 315.00 fee Containing 1.00 ereto belonging or in 	0 acre more anywise appu an indefeasa lien or encu his hei	er- ble m- irs,	
said So feet; t South 1 Together taining, fr An estate in f brance, ar exections, lawfully of IN day of	buth right of Nov de charge South deflect line of said Northwe with all and singular the ree from all exemptions at ad <u>they</u> covenant. fee simple in the said prop and that <u>their</u> , administrators and assig claiming the same, shall at I WITNESS WHEREO April	Ling 90°00'00" to a set 1/4 and the pos- tenements, hereditamen nd right of homestead. <u>that</u> they erty, and have a good heirs, executors and admin rns, in the quiet and pea and will forever warrant of f, we have her A. D. 19.90	" to the right a distant the right a distant int of beginning. Is and appurtenances the d right to convey the sa nistrators, the said grant ceable possession and er and defend. reunto set <u>pur</u> han	listance of 138. the of 315.00 fee Containing 1.00 ereto belonging or in 	0 at to the acre more anywise appu an indefeasal lien or encu <u>his hei</u> inst all perso s 14th	er- ble m- irs, on3	
said So feet; t South 1 Together taining, fr An estate in f brance, ar exections, lawfully of IN day of	buth right of why de thence South deflect line of said Northwe with all and singular the ree from all exemptions ar ad <u>they</u> covenant. fee simple in the said prop nd that <u>their</u> if , administrators and assig claiming the same, shall ar I WITNESS WHEREO	Ling 90°00'00" to a set 1/4 and the pos- tenements, hereditamen nd right of homestead. <u>that</u> they erty, and have a good heirs, executors and admin rns, in the quiet and pea and will forever warrant of f, we have her A. D. 19.90	" to the right a distant the right a distant int of beginning. Is and appurtenances the d right to convey the sa nistrators, the said grant ceable possession and er and defend. reunto set <u>pur</u> han	listance of 138. the of 315.00 fee Containing 1.00 ereto belonging or in 	0 acre more anywise app an indefeasa lien or encu hishei inst all perso s_14th(SEA	er- ble m- irs, ons L)	
said So feet; t South 1 Together taining, fr An estate in f brance, ar exections, lawfully of IN day of	buth right of Nov de charge South deflect line of said Northwe with all and singular the ree from all exemptions at ad <u>they</u> covenant. fee simple in the said prop and that <u>their</u> , administrators and assig claiming the same, shall at I WITNESS WHEREO April	Ling 90°00'00" to a set 1/4 and the pos- tenements, hereditamen nd right of homestead. <u>that</u> they erty, and have a good heirs, executors and admin rns, in the quiet and pea and will forever warrant of f, we have her A. D. 19.90	" to the right a distant the right a distant int of beginning. Is and appurtenances the d right to convey the sa nistrators, the said grant ceable possession and er and defend. reunto set <u>pur</u> han	listance of 138. the of 315.00 fee Containing 1.00 ereto belonging or in 	0 acre more anywise appu an indefeasa lien or encu <u>bis</u> hei inst all perso s_14th(SEA <(SEA	er- ble m- irs, ono L) L)	
said So feet; t South 1 Together taining, fr An estate in f brance, ar exections, lawfully of IN day of	buth right of Nov de charge South deflect line of said Northwe with all and singular the ree from all exemptions at ad <u>they</u> covenant. fee simple in the said prop and that <u>their</u> , administrators and assig claiming the same, shall at I WITNESS WHEREO April	Ling 90°00'00" to a set 1/4 and the point is tenements, hereditamen nd right of homestead. <u>that</u> they erty, and have a good heirs, executors and admin runs, in the quiet and pea and will forever warrant DF, <u>me</u> have her A. D. 19.90 presence of	" to the right a distant the right a distant int of beginning. Is and appurtenances the d right to convey the sa nistrators, the said grant ceable possession and er and defend. reunto set <u>pur</u> han	listance of 138. the of 315.00 fee Containing 1.00 ereto belonging or in 	0 acre more an indefeasa lien or encu hishei inst all perso s_14th (SEA (SEA (SEA	er- ble m- irs, ons L) L) L)	
said So feet; t South 1 Together taining, fr An estate in f brance, ar exections, lawfully of IN day of	buth right of Nov de charge South deflect line of said Northwe with all and singular the ree from all exemptions at ad <u>they</u> covenant. fee simple in the said prop and that <u>their</u> , administrators and assig claiming the same, shall at I WITNESS WHEREO April	Ling 90°00'00" to a ast 1/4 and the po- ast 1/4 and the po- tenements, hereditamen nd right of honestead. <u>that they</u> erty, and have a good heirs, executors and admin rens, in the quiet and pea and will forever warrant of, we have her A. D. 19.90 presence of D.S. PD. \$	" to the right a distant the right a distant int of beginning. Is and appurtenances th d right to convey the sa nistrators, the said grant ceable possession and et and defend. reunto set <u>pur</u> han <u>beach</u>	listance of 138. the of 315.00 fee Containing 1.00 ereto belonging or in 	0 acre more an indefeasa lien or encu <u>Dis</u> <u>hei</u> inst all perso s. 14th (SEA <(SEA	er- ble m- irs, ons L) L) L)	
said So feet; t South 1 Together taining, fr An estate in f brance, ar exections, lawfully of IN day of	buth right of Nov de charge South deflect line of said Northwe with all and singular the ree from all exemptions at ad <u>they</u> covenant. fee simple in the said prop and that <u>their</u> , administrators and assig claiming the same, shall at I WITNESS WHEREO April	Ling 90°00'00" to a ast 1/4 and the po- ast 1/4 and the po- tenements, hereditamen nd right of honestead. <u>that they</u> erty, and have a good heirs, executors and admin- rns, in the quiet and pea and will forever warrant of, we have her A. D. 19.90 presence of We DS. PD. \$ DS. PD. \$ DATE	To the right a distant the right a distant int of beginning. Is and appurtenances the d right to convey the same mistrators, the said grant ceable possession and et and defend. reunto set <u>our</u> han 5.5^{-07}	listance of 138. the of 315.00 fee Containing 1.00 ereto belonging or in 	0 acre more an indefeasa lien or encu hishei inst all perso s_14th (SEA (SEA (SEA	er- ble m- irs, ono L) L) L) L)	
said So feet; t South 1 Together taining, fr An estate in f brance, ar executors, lawfully of IN day of Signed, s	April with right of why de chance South deflect ine of said Northwe with all and singular the ree from all exemptions and they covenant. fee simple in the said prop and that their from the claiming the same, shall and WITNESS WHEREO April realed and delivered in the the same shall and with the same shall and the same shall and t	bing 90°00'00" to a set 1/4 and the point is tenements, hereditamen nd right of homestead. <u>that they</u> herety, and havea goover heirs, executors and admini- rins, in the quiet and pea- and will forever warrant DF, <u>Me</u> have her A. D. 19.90 presence of <u>DS. PD. \$</u> <u>DATE</u> JOE A. FLOWERS,	To the right a distant the right a distant int of beginning. Is and appurtenances the d right to convey the same mistrators, the said grant ceable possession and et and defend. reunto set <u>our</u> han 5.5^{-07}	listance of 138. the of 315.00 fee Containing 1.00 ereto belonging or in 	0 tt.to the acre more anywise appu- an indefeasal lien or encu <u>his</u> hei- inst all person s.14th (SEA (SEA (SEA (SEA	er- ble m- irs, ono L) L) L) L)	
said So feet; t South 1 Together taining, fr An estate in f brance, ar exections, lawfully of Signed, s Signed, s Juit Signed, s	e of Elorida	bing 90°00'00" to a set 1/4 and the point is tenements, hereditamen nd right of homestead. <u>that they</u> herty, and have a goover heirs, executors and admini- rins, in the quiet and pea and will forever warrant ofhave her have her 	To the right a distant the right a distant int of beginning. Is and appurtenances the d right to convey the sa mistrators, the said grant ceable possession and et and defend. reunto set our han $555^{-07^{2}}$ han 4^{-} $10-90$ COMPTROLLER	listance of 138. the of 315.00 fee Containing 1.00 ereto belonging or in 	0 tt.to the acre more anywise appu- an indefeasal lien or encu <u>his</u> hei- inst all person s.14th (SEA (SEA (SEA (SEA	er- ble m- irs, ono L) L) L) L)	
said So feet; t South 1 Together taining, fr An estate in f brance, ar exections, lawfully of Signed, s Signed, s Juit Signed, s	April with right of why de chance South deflect ine of said Northwe with all and singular the ree from all exemptions and they covenant. fee simple in the said prop and that their from the claiming the same, shall and WITNESS WHEREO April realed and delivered in the the same shall and with the same shall and the same shall and t	bing 90°00'00" to a set 1/4 and the point is tenements, hereditamen nd right of homestead. <u>that they</u> herety, and havea goover heirs, executors and admini- rins, in the quiet and pea- and will forever warrant DF, <u>Me</u> have her A. D. 19.90 presence of <u>DS. PD. \$</u> <u>DATE</u> JOE A. FLOWERS,	To the right a distant the right a distant int of beginning. Is and appurtenances the d right to convey the sa mistrators, the said grant ceable possession and et and defend. reunto set our han $555^{-07^{2}}$ han 4^{-} $10-90$ COMPTROLLER	listance of 138. the of 315.00 fee Containing 1.00 ereto belonging or in 	0 tt.to the acre more anywise appu- an indefeasal lien or encu <u>his</u> hei- inst all person s.14th (SEA (SEA (SEA (SEA	er- ble m- irs, ono L) L) L) L)	
said So feet; t South 1 Together taining, fr An estate in f brance, ar exect*ors, lawfully of Signed, s Signed, s Stat Ess	e of Months and County of the second	bing 90°00'00" to a set 1/4 and the point is tenements, hereditamen nd right of homestead. <u>that they</u> herety, and have a good heirs, executors and admin runs, in the quiet and pea and will forever warrant DF, <u>Me</u> have her A. D. 19.90 presence of <u>DS. PD. \$</u> <u>DATE</u> JOE A. FLOWERS, BY: <u>CERT. REG. #59-20</u>	To the right a distant the right a distant int of beginning. Is and appurtenances the d right to convey the said mistrators, the said grant ceable possession and et and defend. reunto set our han 5.5^{-07^3} $\frac{9-12-90}{COMPTROILLER}$ $\frac{9}{2}$	listance of 138. the of 315.00 fee Containing 1.00 ereto belonging or in 	0 tt.to the acre more anywise appu- an indefeasal lien or encu <u>his</u> hei- inst all person s.14th (SEA (SEA (SEA (SEA	er- ble m- irs, ono L) L) L) L)	
said So feet; t South 1 Together taining, fr An estate in f brance, ar exect*ors, lawfully of Signed, s Signed, s Stat Ess	e of Elorida	bing 90°00'00" to a set 1/4 and the point is tenements, hereditamen nd right of homestead. <u>that they</u> herety, and have a good heirs, executors and admin runs, in the quiet and pea and will forever warrant DF, <u>Me</u> have her A. D. 19.90 presence of <u>DS. PD. \$</u> <u>DATE</u> JOE A. FLOWERS, BY: <u>CERT. REG. #59-20</u>	To the right a distant the right a distant int of beginning. Is and appurtenances the d right to convey the said mistrators, the said grant ceable possession and et and defend. reunto set our han 5.5^{-07^3} $\frac{9-12-90}{COMPTROILLER}$ $\frac{9}{2}$	listance of 138. the of 315.00 fee Containing 1.00 ereto belonging or in 	0 tt.to the acre more anywise appu- an indefeasal lien or encu <u>his</u> hei- inst all person s.14th (SEA (SEA (SEA (SEA	er- ble m- irs, ono L) L) L) L)	
said So feet; t South 1 Together taining, fr An estate in f brance, ar exect 'ors, lawfully of Signed, s Signed, s Stat Est brance, ar Stat	buth right of we de thence South deflect ine of said Northwe with all and singular the ree from all exemptions and they covenant fee simple in the said prop nd that their	Ling 90°00'00" to the set 1/4 and the point of the set 1/4 and the set 1/4	To the right a distant the right a distant int of beginning. Is and appurtenances the d right to convey the said mistrators, the said grant ceable possession and et and defend. reunto set our han 5.5^{-07^3} $\frac{9-12-70}{2000}$ COMPTROILER 1000000000000000000000000000000000000	listance of 138. the of 315.00 fee Containing 1.00 ereto belonging or in the seized of the	0 tt to the acre more an indefeasa lien or encu ts_hei inst all perso s_14th (SEA (SEA (SEA (SEA (SEA (SEA (SEA (SEA) y g y g y g vho extented	er- ble m- irs, ons L) L) L) L) L) L) L)	
said So feet; t South 1 Together taining, fr An estate in f brance, ar exect 'ors, lawfully of Signed, s Signed, s Stat Est his wife, toregoing	buth right of we de thence South deflect ine of said Northwe with all and singular the ree from all exemptions and they covenant fee simple in the said prop nd that their	Ling 90°00'00" to the set 1/4 and the post ast 1/4 and the post tenements, hereditamen and right of homestead. 	To the right a distant the right a distant int of beginning. Is and appurtenances the d right to convey the said mistrators, the said grant ceable possession and et and defend. reunto set our han 5.5^{-07} $\frac{9}{17} - 90$ COMPTROLLER $\frac{9}{17} - 90$ COMPTROLLER COMPTROLLER COMPTROLLER COMPTROLLER COMPTROLLER COMPTROLLER COMPTROLLER COMPTROLLER COMPTROLLER COMPTROLLER COMPTROLLER COMPTROLL	listance of 138. the of 315.00 fee Containing 1.00 ereto belonging or in the seized of the	0 tt to the acre more an indefeasa lien or encu ts_hei inst all perso s_14th (SEA (SEA (SEA (SEA (SEA (SEA (SEA (SEA) y g y g y g vho extented	er- ble m- irs, ons L) L) L) L) L) L) L)	
said So feet; t South 1 Together taining, fr An estate in f brance, ar exect 'ors, lawfully of Signed, s Signed, s Stat Est his wife, toregoing	buth right of we de thence South deflect ine of said Northwe with all and singular the ree from all exemptions and they covenant fee simple in the said prop nd that their	Ling 90°00'00" to the set 1/4 and the post ast 1/4 and the post tenements, hereditamen and right of homestead. 	To the right a distant the right a distant int of beginning. Is and appurtenances the d right to convey the said mistrators, the said grant ceable possession and et and defend. reunto set our han 5.5^{-07} $\frac{9}{17} - 90$ COMPTROLLER $\frac{9}{17} - 90$ COMPTROLLER COMPTROLLER COMPTROLLER COMPTROLLER COMPTROLLER COMPTROLLER COMPTROLLER COMPTROLLER COMPTROLLER COMPTROLLER COMPTROLLER COMPTROLL	listance of 138. the of 315.00 fee Containing 1.00 ereto belonging or in the seized of the	0 tt to the acre more an indefeasa lien or encu ts_hei inst all perso s_14th (SEA (SEA (SEA (SEA (SEA (SEA (SEA (SEA) y g y g y g vho extented	er- ble m- irs, ons L) L) L) L) L) L) L) L)	
said So feet; t South 1 Together taining, fr An estate in f brance, ar exections, lawfully of Signed, su Signed, su Signed, su Stat Estat his wife, toregoing G	buth right of we de thence South deflect ine of said Northwe with all and singular the ree from all exemptions and they covenant fee simple in the said prop nd that their	Ling 90°00'00" to the set 1/4 and the point in the set 1/4 and the point is tenements, hereditamen and right of honestead. 	To the right a distant the right a distant int of beginning. Is and appurtenances the d right to convey the sa nistrators, the said grant ceable possession and et and defend. reunto set <u>our</u> han <u>5.5</u> 07^3 <u>4-12-90</u> COMPTROLLER <u>4-12-90</u> COMPTROLLER <u>5.3328-27-01</u> Benald Reed, Sr. , and <u>China P.</u> ridual <u>5</u> . described by s recuted the same for the	listance of 138. the of 315.00 fee Containing 1.00 ereto belonging or in the seized of the	0 tt to the acre more an indefeasa lien or encu ts_hei inst all perso s_14th (SEA 	er- ble m- irs, ons L) L) L) L) L) L) L) L)	
said So feet; t South 1 Together taining, fr An estate in f brance, ar exections, lawfully of Signed, s Signed, s Signed, s Stat Est his wife, toregoin G This ins Small	buth right of wy de cherce South deflect line of said Northwe with all and singular the ree from all exemptions and they covenant fee simple in the said prop nd that their	bing 90°00'00" to a set 1/4 and the point is tenements, hereditamen nd right of homestead. <u>that they</u> merty, and have a good heirs, executors and admin runs, in the quiet and pea and will forever warrant of <u>Mention</u> have her <u>A. D. 19.90</u> presence of <u>DS. PD. \$</u> <u>DATE</u> JOE A. FLOWERS, <u>BY:</u> <u>CERT. REG. #59-20</u> mally appeared <u>CERT. REG. #59-20</u> construction	To the right a distant the right a distant int of beginning. Is and appurtenances the d right to convey the sa nistrators, the said grant ceable possession and et and defend. reunto set <u>our</u> han <u>5.5</u> 07^3 <u>4-12-90</u> COMPTROLLER <u>4-12-90</u> COMPTROLLER <u>5.3328-27-01</u> Benald Reed, Sr. , and <u>China P.</u> ridual <u>5</u> . described by s recuted the same for the	listance of 138. the of 315.00 fee Containing 1.00 ereto belonging or in the seized of the	0 acre more anindefeasa lien or encu nist all persons s. 14th (SEA	er- ble m- irs, ons L) L) L) L) L) L) L) L)	
said So feet; t South 1 Together taining, fr An estate in f brance, ar exections, lawfully of Signed, su Signed, su Signe	buth right of wy de thence South deflect line of said Northwe with all and singular the ree from all exemptions and they covenant fee simple in the said prop nd that their reflection of the their reflection of the same, shall and WITNESS WHEREO April calcal and delivered in the the of flooridat cambia County effore the subscriber person , known to me, and know g instrument and acknow Siven under my hand and strument was prepared to	bing 90°00'00" to a set 1/4 and the point is tenements, hereditamen nd right of homestead. <u>that they</u> merty, and have a good heirs, executors and admin runs, in the quiet and pea and will forever warrant of <u>Mention</u> have her <u>A. D. 19.90</u> presence of <u>DS. PD. \$</u> <u>DATE</u> JOE A. FLOWERS, <u>BY:</u> <u>CERT. REG. #59-20</u> mally appeared <u>CERT. REG. #59-20</u> construction	To the right a distant the right a distant int of beginning. Is and appurtenances the d right to convey the sa nistrators, the said grant ceable possession and et and defend. reunto set <u>our</u> han <u>5.5</u> 07^3 <u>4-12-90</u> COMPTROLLER <u>4-12-90</u> COMPTROLLER <u>5.3328-27-01</u> Benald Reed, Sr. , and <u>China P.</u> ridual <u>5</u> . described by s recuted the same for the	listance of 138. the of 315.00 fee Containing 1.00 ereto belonging or in the fill is interest interest, and the fill is interest, again d S and seal S the Reed aid name in and uses and purposes the Markowski and the fill is interest the fill is intere	0 tt to the acre more an indefeasa lien or encu ts_hei inst all perso s_14th (SEA 	er- ble m- irs, ons L) L) L) L) L) L) L) L)	
said So feet; t South 1 Together taining, fr An estate in f brance, ar exections, lawfully of Signed, s Signed, s Signed, s Stat Est his wife, toregoin G This ins Small	buth right of wy de cherce South deflect line of said Northwe with all and singular the ree from all exemptions and they covenant fee simple in the said prop nd that their	bing 90°00'00" to a set 1/4 and the point is tenements, hereditamen nd right of homestead. <u>that they</u> merty, and have a good heirs, executors and admin runs, in the quiet and pea and will forever warrant of <u>Mention</u> have her <u>A. D. 19.90</u> presence of <u>DS. PD. \$</u> <u>DATE</u> JOE A. FLOWERS, <u>BY:</u> <u>CERT. REG. #59-20</u> mally appeared <u>CERT. REG. #59-20</u> construction	To the right = distant the right = distant int of beginning. Is and appurtenances the d right to convey the said mistrators, the said grant ceable possession and et and defend. reunto set our hant S_{3}^{2} has a set of the factor of the distance of the same for the day of Ap Willier	listance of 138. the of 315.00 fee Containing 1.00 ereto belonging or in the fill is interest interest, and the fill is interest, again d S and seal S the Reed aid name in and uses and purposes the Markowski and the fill is interest the fill is intere	0 tt to the acre more an indefeasa lien or encu ts_hei inst all perso s_14th (SEA 	er- ble m- irs, ons L) L) L) L) L) L) L) L)	

e El co

OR BK 4318 P61819 Escambia County, Florida INSTRUMENT 98-535640 I.

NOTICE OF LIEN

......

RCD Oct 06, 1998 11:56 am Escambia County, Florida

STATE OF FLORIDA COUNTY OF ESCAMBIA

Ernie Lee Magaha Clerk of the Circuit Court INSTRUMENT 98-535640

FIRE PROTECTION MUNICIPAL SERVICE BENEFIT UNIT (MSBU)

Re: REED DONALD & CHINA 854 GULF BEACH HWY PENSACOLA FL 32507-3242

ACCT.NO. 09 4687 000 000

AMOUNT \$52.82

. I.

THIS Notice of Lien is hereby filed pursuant to Section 1-15-63 of the Escambia County, Florida Code of Ordinances for delinquent annual assessments for fiscal years prior to and including September 30, 1998 plus a 10% penalty charge against real property, more particularly described as:

BEG AT SE COR OF NW 1/4 OF SEC W ALG S LI 1704 5/10 FT N 090 DEG RT 315 FT TO S R/W LI OF ORA DR E ALG R/W 557 5/10 FT N 90 DEG TO LEFT 275 FT 89 DEG 24 MIN E PROP.NO. 29 2S 31 2400 000 000

filed in the public records of Escambia County. This constitutes a lien against the property identified above until discharged and satisfied by payment to the Clerk of the Circuit Court of the lien, plus penalties, in the total amount of \$52.82. Evidence of discharge and satisfaction of this lien can be recorded in the public records of Escambia County, Florida by the Clerk of the Circuit Court.

This lien shall not be assigned to any person. Until fully satisfied by payment, discharged or barred by law, this lien shall remain equal in rank and dignity with the liens of all state, county, district or municipal taxes and special assessments and superior in rank and dignity to all other subsequently filed liens, encumbrances, titles and claims in, to, or against the property. This lien may be enforced at any time by the Board of County Commissioners subsequent to the date of recorded lien, including all penalties, plus costs and a reasonable attorney's fee by proceedings in a court of equity to foreclose liens in the manner in which a mortgage lien is foreclosed or under the provisions of Chapter 173, Florida Statutes or the collection and enforcement of payment thereof may be accomplished by any other method authorized by law

Lee Magaha Ernie ircuit Cour er Waltota Deputy Finance Director E CAN Chinese . Lee Magaha of the Cricuin Court, TOF CIRCUIT COURT OF CIRCUIT NAMES OF rnie erk DUCY

OR BK 4459 P60486 Escambia County, Florida INSTRUMENT 99-651615

RCD Aug 26, 1999 08:01 am Escambia County, Florida

NOTICE OF LIEN

Ernie Lee Magaha Clerk of the Circuit Court INSTRUMENT 99-651615

STATE OF FLORIDA COUNTY OF ESCAMBIA

FIRE PROTECTION MUNICIPAL SERVICE BENEFIT UNIT (MSBU)

REED DONALD & CHINA 854 GULF BEACH HWY PENSACOLA FL 32507-3242 Re:

ACCT.NO. 09 4687 000 000

AMOUNT \$9.56

THIS Notice of Lien is hereby filed pursuant to Section 1-15-63 of the Escambia County, Florida Code of Ordinances for delinquent annual assessments for the fiscal year October 1, 1998 through September 30, 1999 plus a 10% penalty charge against real property, more particularly described as:

BEG AT SE COR OF NW 1/4 OF SEC W ALG S LI 1704 5/10 FT N 090 DEG RT 315 FT TO S R/W LI OF ORA DR E ALG R/W 557 5/10 FT N 90 DEG TO LEFT 275 FT 89 DEG 24 MIN E PROP.NO. 29 2S 31 2400 000 000

filed in the public records of Escambia County. This constitutes a lien against the property identified above until discharged and satisfied by payment to the Clerk of the Circuit Court of the lien, plus penalties, in the total amount of \$9.56. Evidence of discharge and satisfaction of this lien can be recorded in the public records of Escambia County, Florida by the Clerk of the Circuit Court.

This lien shall not be assigned to any person. Until fully satisfied by payment, discharged or barred by law, this lien shall remain equal in rank and dignity with the liens of all state, county, district or municipal taxes and special assessments and superior in rank and dignity to all other subsequently filed liens, encumbrances, titles and claims in, to, or against the property. This lien may be enforced at any time by the Board of County Commissioners subsequent to the date of recording of this Notice of Lien for the amount due under the recorded lien, including all penalties, plus costs and a reasonable attorney's fee by proceedings in a court of equity to fore-close liens in the manner in which a mortgage lien is foreclosed or under the provisions of Chapter 172, Florida Statutes or the collec-tion and enforcement of payment thereof may be accomplished by any other method authorized by law:

[Al

Date:	05/24/1999		by:	the Circuit Co Magaha M. McBroarty Y Finance Dire	1. Sunto
by	Lee Magaha of the Circui MAGLOANL uty/Clerk	B:Amell	Deput	y Finance Dire	ctor O

IN THE COUNTY COURT IN AND FOR ESCAMBIA COUNTY, STATE OF FLORIDA, CIVIL DIVISION

OR BK 5514 PG1719 Escambia County, Florida INSTRUMENT 2004-296550

ASSET ACCEPTANCE LLC Plaintiff,

vs.

Case No: 2004 SC 3213

DONALD E REED JR

RCD Oct 28, 2004 09:40 am Escambia County, Florida

Defendant(s).

ERNIE LEE MAGAHA / Clerk of the Circuit Court INSTRUMENT 2004-296550

FINAL JUDGMENT AGAINST DEFENDANT

THIS ACTION was heard before the Court on 09/10/04. IT IS ORDERED AND ADJUDGED;

That judgment be, and the same is hereby entered in favor of the Plaintiff, ASSET ACCEPTANCE LLC, 6985 Miller Road, Warren, MI 48092, and against Defendant DONALD E REED JR 1215 N 7TH AVE PENSACOLA, FL 32503-5920 in the sum of \$979.56 on principal, \$276.72 as prejudgment interest, with costs of \$99.50 for a total sum of \$1355.78 which sum shall bear interest of 7% per year for all of which let execution issue. It is further;

ORDERED AND ADJUDGED that defendant shall complete FLorida Small Claims Rules Form 7.343 (Fact Information Sheet) and return it to the plaintiff's attorney within forty five (45) days from the date of this Final Judgment, unless the Final Judgment is satisfied or a motion for new trial or notice of appeal is filed.

Jurisdiction in this case is retained to enter further orders that are proper to compel the defendant to complete form 7.343 and return it to the plaintiff's attorney.

Done and ordered at escambia county this 2	. <u>5</u>
<u>OCTODER</u> , 2 <u>009</u> .	
COUNTY COURT JUDGE	ion for I
cc: ASSET ACCEPTANCE LLC C/O Rodolfo J. Miro, P.C Brandon, FL 33509, Bar - 0103799	
DONALD E REED JR 1215 N 7TH AVE PENSACOLA FL 32503-5920	RHIELEED RHOFCHR AMBIA O OCT 25
11058005	DIVISIO

Recorded in Public Records 9/28/2023 9:40 AM OR Book 9047 Page 1602, Instrument #2023078975, Pam Childers Clerk of the Circuit Court Escambia County, FL Recording \$10.00

New lien



Florida Department of Revenue WARRANT

DONALD EDWARD REED)	Tax		: Sales and Use Tax		
314 N DE VILLIERS ST		Business	Partner #	: 1508813		
PENSACOLA, FL 32501-3	8862	Contract (Object #	: 00015162685		
		FEIN				
		Warrant #		: 1000000965718		
		Re: Warra	nt issued u	nder Chapter		
			212	Florida Statutes		
)A .R, THE CLERKS OF THE CIRC IHE SHERIFFS OF THE STATE		ND			
	ECTION OF DELINQUENT	Sales and Us	e Tax		T	AX(ES).
The taxpayer named at	-	mbia				, is
	ment of Revenue, State of Flori	da, in the follow	ing amour	nts:		
	TAX	\$	612.			
	PENALTY	\$	643.			
	INTEREST	\$		02		
	TOTAL	\$	1262. 20.			
	FEE(S) GRAND TOTAL	\$ \$	1282.			
after January 1, 2000, a	before December 31, 1999, inte a floating rate of interest applie d official seal in this City of	rest is due at the s in accordance Pensacola	e rate of 1 with section	2% per annum. For retu ion 213.235, Florida Stat	irns due oi tutes.	n or
Escambia	County, Florid	da. this 27th	dav of	September	2023	
· UNEAT SEC	THE STATE OF THE S	Departm This inst / Please bill to	ent of Rev rument pre Adti a, Departm	ntive Director renue, State of Florida epared by: Management norized Agent ent of Revenue CENTER		
		2205 LA VIST Pensacola, Fl				DR-78

R. 04/18

STATE OF FLORIDA COUNTY OF ESCAMBIA

CERTIFICATE OF NOTICE OF MAILING NOTICE OF APPLICATION FOR TAX DEED

CERTIFICATE # 04216 of 2021

I, PAM CHILDERS, CLERK OF THE CIRCUIT COURT OF ESCAMBIA COUNTY, FLORIDA, do hereby certify that I did on August 17, 2023, mail a copy of the foregoing Notice of Application for Tax Deed, addressed to:

DONALD REEDASSET ACCEPTANCE LLC854 GULF BEACH HWY6985 MILLER RDPENSACOLA, FL 32507-3242WARREN MI 48092

ASSET ACCEPTANCE LLC C/O RODOLFO J MIRO PO BOX 9065 BRANDON FL 33509 DONALD E REED JR 1215 N 7TH AVE PENSACOLA FL 32503

ESCAMBIA COUNTY / COUNTY ATTORNEY 221 PALAFOX PLACE STE 430 PENSACOLA FL 32502

WITNESS my official seal this 17th day of August 2023.



PAM CHILDERS CLERK OF THE CIRCUIT COURT ESCAMBIA COUNTY, FLORIDA

THERE ARE UNPAID TAXES ON PROPERTY WHICH YOU OWN OR IN WHICH YOU HAVE A LEGAL INTEREST. THE PROPERTY WILL BE SOLD AT PUBLIC AUCTION ON October 4, 2023, UNLESS THE TAXES ARE PAID. SHOULD YOU NEED FURTHER INFORMATION CONTACT THE CLERK OF THE CIRCUIT COURT IMMEDIATELY AT THE COUNTY COURTHOUSE IN PENSACOLA, FLORIDA, OR CALL 850-595-3793.

NOTICE OF APPLICATION FOR TAX DEED

NOTICE IS HEREBY GIVEN, That ASSEMBLY TAX 36 LLC holder of Tax Certificate No. 04216, issued the 1st day of June, A.D., 2021 has filed same in my office and has made application for a tax deed to be issued thereon. Said certificate embraces the following described property in the County of Escambia, State of Florida, to wit:

BEG AT SE COR OF NW 1/4 OF SEC W ALG S LI 1704 5/10 FT N 090 DEG RT 315 FT TO S R/W LI OF ORA DR E ALG R/W 557 5/10 FT N 90 DEG TO LEFT 275 FT 89 DEG 24 MIN E 1140 8/10 FT TO E LI OF NW 1/4 S ALG E LI 590 FT TO POB OR 2594 P 705 OR 7281 P 1762 LESS OR 2630 P 531 BROWN LESS OR 2843 P 729 BROWN

SECTION 29, TOWNSHIP 2 S, RANGE 31 W

TAX ACCOUNT NUMBER 094687000 (1023-48)

The assessment of the said property under the said certificate issued was in the name of

DONALD REED

Unless said certificate shall be redeemed according to law, the property described therein will be sold to the highest bidder at public auction at 9:00 A.M. on the first Wednesday in the month of October, which is the 4th day of October 2023.

Dated this 14th day of August 2023.

In accordance with the AMERICANS WITH DISABILITIES ACT, if you are a person with a disability who needs special accommodation in order to participate in this proceeding you are entitled to the provision of certain assistance. Please contact Emily Hogg not later than seven days prior to the proceeding at Escambia County Government Complex, 221 Palafox Place Ste 110, Pensacola FL 32502. Telephone: 850-595-3793.



PAM CHILDERS CLERK OF THE CIRCUIT COURT ESCAMBIA COUNTY, FLORIDA

THERE ARE UNPAID TAXES ON PROPERTY WHICH YOU OWN OR IN WHICH YOU HAVE A LEGAL INTEREST. THE PROPERTY WILL BE SOLD AT PUBLIC AUCTION ON October 4, 2023, UNLESS THE TAXES ARE PAID. SHOULD YOU NEED FURTHER INFORMATION CONTACT THE CLERK OF THE CIRCUIT COURT IMMEDIATELY AT THE COUNTY COURTHOUSE IN PENSACOLA, FLORIDA, OR CALL 850-595-3793.

NOTICE OF APPLICATION FOR TAX DEED

NOTICE IS HEREBY GIVEN, That **ASSEMBLY TAX 36 LLC** holder of **Tax Certificate No. 04216**, issued the **1st** day of **June**, **A.D.**, **2021** has filed same in my office and has made application for a tax deed to be issued thereon. Said certificate embraces the following described property in the County of Escambia, State of Florida, to wit:

BEG AT SE COR OF NW 1/4 OF SEC W ALG S LI 1704 5/10 FT N 090 DEG RT 315 FT TO S R/W LI OF ORA DR E ALG R/W 557 5/10 FT N 90 DEG TO LEFT 275 FT 89 DEG 24 MIN E 1140 8/10 FT TO E LI OF NW 1/4 S ALG E LI 590 FT TO POB OR 2594 P 705 OR 7281 P 1762 LESS OR 2630 P 531 BROWN LESS OR 2843 P 729 BROWN

SECTION 29, TOWNSHIP 2 S, RANGE 31 W

TAX ACCOUNT NUMBER 094687000 (1023-48)

The assessment of the said property under the said certificate issued was in the name of

DONALD REED

Unless said certificate shall be redeemed according to law, the property described therein will be sold to the highest bidder at public auction at 9:00 A.M. on the first Wednesday in the month of October, which is the 4th day of October 2023.

Dated this 14th day of August 2023.

In accordance with the AMERICANS WITH DISABILITIES ACT, if you are a person with a disability who needs special accommodation in order to participate in this proceeding you are entitled to the provision of certain assistance. Please contact Emily Hogg not later than seven days prior to the proceeding at Escambia County Government Complex, 221 Palafox Place Ste 110, Pensacola FL 32502. Telephone: 850-595-3793.

Post Property:

1670 ORA DR 32506



PAM CHILDERS CLERK OF THE CIRCUIT COURT ESCAMBIA COUNTY, FLORIDA

THERE ARE UNPAID TAXES ON PROPERTY WHICH YOU OWN OR IN WHICH YOU HAVE A LEGAL INTEREST. THE PROPERTY WILL BE SOLD AT PUBLIC AUCTION ON October 4, 2023, UNLESS THE TAXES ARE PAID. SHOULD YOU NEED FURTHER INFORMATION CONTACT THE CLERK OF THE CIRCUIT COURT IMMEDIATELY AT THE COUNTY COURTHOUSE IN PENSACOLA, FLORIDA, OR CALL 850-595-3793.

NOTICE OF APPLICATION FOR TAX DEED

NOTICE IS HEREBY GIVEN, That **ASSEMBLY TAX 36 LLC** holder of **Tax Certificate No. 04216**, issued the **1st** day of **June**, **A.D.**, **2021** has filed same in my office and has made application for a tax deed to be issued thereon. Said certificate embraces the following described property in the County of Escambia, State of Florida, to wit:

BEG AT SE COR OF NW 1/4 OF SEC W ALG S LI 1704 5/10 FT N 090 DEG RT 315 FT TO S R/W LI OF ORA DR E ALG R/W 557 5/10 FT N 90 DEG TO LEFT 275 FT 89 DEG 24 MIN E 1140 8/10 FT TO E LI OF NW 1/4 S ALG E LI 590 FT TO POB OR 2594 P 705 OR 7281 P 1762 LESS OR 2630 P 531 BROWN LESS OR 2843 P 729 BROWN

SECTION 29, TOWNSHIP 2 S, RANGE 31 W

TAX ACCOUNT NUMBER 094687000 (1023-48)

The assessment of the said property under the said certificate issued was in the name of

DONALD REED

Unless said certificate shall be redeemed according to law, the property described therein will be sold to the highest bidder at public auction at 9:00 A.M. on the **first** Wednesday in the month of October, which is the **4th** day of October 2023.

Dated this 14th day of August 2023.

In accordance with the AMERICANS WITH DISABILITIES ACT, if you are a person with a disability who needs special accommodation in order to participate in this proceeding you are entitled to the provision of certain assistance. Please contact Emily Hogg not later than seven days prior to the proceeding at Escambia County Government Complex, 221 Palafox Place Ste 110, Pensacola FL 32502. Telephone: 850-595-3793.

Personal Services:

DONALD REED 854 GULF BEACH HWY PENSACOLA, FL 32507-3242



PAM CHILDERS CLERK OF THE CIRCUIT COURT ESCAMBIA COUNTY, FLORIDA

By: Emily Hogg Deputy Clerk

ESCAMBIA COUNTY SHERIFF'S OFFICE ESCAMBIA COUNTY, FLORIDA

NON-ENFORCEABLE RETURN OF SERVICE

Document Number: ECSO23CIV029690NON Court: TAX DEED

Agency Number: 23-009039

County: ESCAMBIA Case Number: CERT NO 04216 2021

Attorney/Agent:

PAM CHILDERS CLERK OF COURT TAX DEED

Plaintiff: RE: DONALD REED Defendant:

Type of Process: NOTICE OF APPLICATION FOR TAX DEED

Received this Writ on 8/18/2023 at 9:00 AM and served same at 3:54 PM on 8/22/2023 in ESCAMBIA COUNTY, FLORIDA, by serving POST PROPERTY, the within named, to wit:

POSTED TO PROPERTY AS INSTRUCTED BY CLERKS OFFICE

CHIP W SIMMONS, SHERIFF ESCAMBIA COUNTY, FLORIDA

925 By:

D. NELSON, CPS Service Fee: \$40.00 Receipt No: BILL

Printed By: MRM

1023-48

THERE ARE UNPAID TAXES ON PROPERTY WHICH YOU OWN OR IN WHICH YOU HAVE A LEGAL INTEREST. THE PROPERTY WILL BE SOLD AT PUBLIC AUCTION ON October 4, 2023, UNLESS THE TAXES ARE PAID. SHOULD YOU NEED FURTHER INFORMATION CONTACT THE CLERK OF THE CIRCUIT COURT IMMEDIATELY AT THE COUNTY COURTHOUSE IN PENSACOLA, FLORIDA, OR CALL 850-595-3793.

NOTICE OF APPLICATION FOR TAX DEED

NOTICE IS HEREBY GIVEN, That **ASSEMBLY TAX 36 LLC** holder of **Tax Certificate No. 04216**, issued the **1st** day of **June**, **A.D.**, **2021** has filed same in my office and has made application for a tax deed to be issued thereon. Said certificate embraces the following described property in the County of Escambia, State of Florida, to wit:


BEG AT SE COR OF NW 1/4 OF SEC W ALG S LI 1704 5/10 FT N 090 DEG RT 315 FT TO S R/W LI OF ORA DR E ALG R/W 557 5/10 FT N 90 DEG TO LEFT 275 FT 89 DEG 24 MIN E 1140 8/10 FT TO E LI OF NW 1/4 S ALG E LI 590 FT TO POB OR 2594 P 705 OR 7281 P 1762 LESS OR 2630 P 531 BROWN LESS OR 2843 P 729 BROWN

SECTION 29, TOWNSHIP 2 S, RANGE 31 W

TAX ACCOUNT NUMBER 094687000 (1023-48)

The assessment of the said property under the said certificate issued was in the name of

DONALD REED



Unless said certificate shall be redeemed according to law, the property described therein will be sold to the highest bidder at public auction at 9:00 A.M. on the **first** Wednesday in the month of October, which is the **4th** day of October 2023.

Dated this 14th day of August 2023.

In accordance with the AMERICANS WITH DISABILITIES ACT, if you are a person with a disability who needs special accommodation in order to participate in this proceeding you are entitled to the provision of certain assistance. Please contact Emily Hogg not later than seven days prior to the proceeding at Escambia County Government Complex, 221 Palafox Place Ste 110, Pensacola FL 32502. Telephone: 850-595-3793.

Post Property:

1670 ORA DR 32506



PAM CHILDERS CLERK OF THE CIRCUIT COURT ESCAMBIA COUNTY, FLORIDA

ESCAMBIA COUNTY SHERIFF'S OFFICE ESCAMBIA COUNTY, FLORIDA

NON-ENFORCEABLE RETURN OF SERVICE 1023-48

Document Number: ECSO23CIV029687NON

Agency Number: 23-009037

Court: TAX DEED County: ESCAMBIA Case Number: CERT NO 04216 2021

Attorney/Agent:

PAM CHILDERS CLERK OF COURT TAX DEED

ESCA	1073	CLERK,
MBIA C	AUG 30	COME COME
ESCAMBIA COUNTY, FL	A II: 10	AM CHILDERS C& COMPTROLLER FILED

Plaintiff: RE: DONALD REED Defendant:

Type of Process: NOTICE OF APPLICATION FOR TAX DEED

Non-Executed

Received this Writ on 8/18/2023 at 9:00 AM and after a diligent search in ESCAMBIA COUNTY, FLORIDA for DONALD REED , Writ was returned to court UNEXECUTED on 8/23/2023 for the following reason:

PER SON, ABOVE SUBJECT IS DECEASED.

CHIP W SIMMONS, SHERIFF ESCAMBIA COUNTY, FLORIDA

'25 By: D. NELSON, CPS

Service Fee: \$40.00 Receipt No: BILL

Printed By: LCMITCHE

THERE ARE UNPAID TAXES ON PROPERTY WHICH YOU OWN OR IN WHICH YOU HAVE A LEGAL INTEREST. THE PROPERTY WILL BE SOLD AT PUBLIC AUCTION ON October 4, 2023, UNLESS THE TAXES ARE PAID. SHOULD YOU NEED FURTHER INFORMATION CONTACT THE CLERK OF THE CIRCUIT COURT IMMEDIATELY AT THE COUNTY COURTHOUSE IN PENSACOLA, FLORIDA, OR CALL 850-595-3793.

NOTICE OF APPLICATION FOR TAX DEED

NOTICE IS HEREBY GIVEN, That **ASSEMBLY TAX 36 LLC** holder of **Tax Certificate No. 04216**, issued the **1st** day of **June**, **A.D.**, **2021** has filed same in my office and has made application for a tax deed to be issued thereon. Said certificate embraces the following described property in the County of Escambia, State of Florida, to wit:

BEG AT SE COR OF NW 1/4 OF SEC W ALG S LI 1704 5/10 FT N 090 DEG RT 315 FT TO S R/W LI OF ORA DR E ALG R/W 557 5/10 FT N 90 DEG TO LEFT 275 FT 89 DEG 24 MIN E 1140 8/10 FT TO E LI OF NW 1/4 S ALG E LI 590 FT TO POB OR 2594 P 705 OR 7281 P 1762 LESS OR 2630 \$531 BROWN LESS OR 2843 P 729 BROWN

SECTION 29, TOWNSHIP 2 S, RANGE 31 W

TAX ACCOUNT NUMBER 094687000 (1023-48)

The assessment of the said property under the said certificate issued was in the name of

DONALD REED

Unless said certificate shall be redeemed according to law, the property described therein will be sold to the highest bidder at public auction at 9:00 A.M. on the **first** Wednesday in the month of October, which is the **4th** day of October 2023.

Dated this 14th day of August 2023.

In accordance with the AMERICANS WITH DISABILITIES ACT, if you are a person with a disability who needs special accommodation in order to participate in this proceeding you are entitled to the provision of certain assistance. Please contact Emily Hogg not later than seven days prior to the proceeding at Escambia County Government Complex, 221 Palafox Place Ste 110, Pensacola FL 32502. Telephone: 850-595-3793.

Personal Services:

DONALD REED 854 GULF BEACH HWY PENSACOLA, FL 32507-3242



PAM CHILDERS CLERK OF THE CIRCUIT COURT ESCAMBIA COUNTY, FLORIDA

THERE ARE UNPAID TAXES ON PROPERTY WHICH YOU OWN OR IN WHICH YOU HAVE A LEGAL INTEREST. THE PROPERTY WILL BE SOLD AT PUBLIC AUCTION ON October 4, 2023, UNLESS THE TAXES ARE PAID. SHOULD YOU NEED FURTHER INFORMATION CONTACT THE CLERK OF THE CIRCUIT COURT IMMEDIATELY AT THE COUNTY COURTHOUSE IN PENSACOLA, FLORIDA, OR CALL 850-595-3793.

NOTICE OF APPLICATION FOR TAX DEED

NOTICE IS HEREBY GIVEN, That **ASSEMBLY TAX 36 LLC** holder of **Tax Certificate No. 04216**, issued the **1st** day of **June**, **A.D.**, **2021** has filed same in my office and has made application for a tax deed to be issued thereon. Said certificate embraces the following described property in the County of Escambia, State of Florida, to wit:

BEG AT SE COR OF NW 1/4 OF SEC W ALG S LI 1704 5/10 FT N 090 DEG RT 315 FT TO S R/W LI OF ORA DR E ALG R/W 557 5/10 FT N 90 DEG TO LEFT 275 FT 89 DEG 24 MIN E 1140 8/10 FT TO E LI OF NW 1/4 S ALG E LI 590 FT TO POB OR 2594 P 705 OR 7281 P 1762 LESS OR 2630 P 531 BROWN LESS OR 2843 P 729 BROWN

SECTION 29, TOWNSHIP 2 S, RANGE 31 W

TAX ACCOUNT NUMBER 094687000 (1023-48)

The assessment of the said property under the said certificate issued was in the name of

DONALD REED

Unless said certificate shall be redeemed according to law, the property described therein will be sold to the highest bidder at public auction at 9:00 A.M. on the **first** Wednesday in the month of October, which is the **4th day of October 2023**.

Dated this 14th day of August 2023.

In accordance with the AMERICANS WITH DISABILITIES ACT, if you are a person with a disability who needs special accommodation in order to participate in this proceeding you are entitled to the provision of certain assistance. Please contact Emily Hogg not later than seven days prior to the proceeding at Escambia County Government Complex, 221 Palafox Place Ste 110, Pensacola FL 32502. Telephone: 850-595-3793.

Personal Services:

DONALD REED 854 GULF BEACH HWY PENSACOLA, FL 32507-3242



PAM CHILDERS CLERK OF THE CIRCUIT COURT ESCAMBIA COUNTY, FLORIDA

DONALD REED [1023-48] 854 GULF BEACH HWY PENSACOLA, FL 32507-3242 ASSET ACCEPTANCE LLC [1023-48] 6985 MILLER RD WARREN MI 48092

9171 9690 0935 0128 1047 62

9171 9690 0935 0128 1047 55

ASSET ACCEPTANCE LLC [1023-48] C/O RODOLFO J MIRO PO BOX 9065 BRANDON FL 33509 DONALD E REED JR [1023-48] 1215 N 7TH AVE PENSACOLA FL 32503

9171 9690 0935 0128 1047 48


9171 9690 0935 0128 1047 31

ESCAMBIA COUNTY / COUNTY ATTORNEY [1023-48] 221 PALAFOX PLACE STE 430 PENSACOLA FL 32502

9171 9690 0935 0128 1047 24











SUMMATION WEEKLY

A Weekly Publication of the Escambia-Santa Rosa Bar Association Since 2014

NOTICE OF APPLICATION FOR TAX DEED

NOTICE IS HEREBY GIVEN That ASSEMBLY TAX 36 LLC holder of Tax Certificate No. 04216, issued the 1st day of June, A.D. 2021 has filed same in my office and has made application for a tax deed to be issued thereon. Said certificate embraces the following described property in the County of Escambia, State of Florida, to wit:

BEG AT SE COR OF NW 1/4 OF SEC W ALG S LI 1704 5/10 FT N 090 DEG RT 315 FT TO S RW LI OF ORA DR E ALG RW 557 5/10 FT N 90 DEG TO LEFT 275 FT 89 DEG 24 MIN E 1140 8/10 FT TO E LI OF NW 1/4 S ALG E LI 590 FT TO POB OR 2594 P 705 OR 7281 P 1762 LESS OR 2630 P 531 BROWN LESS OR 2843 P 729 BROWN

SECTION 29, TOWNSHIP 2 S, RANGE 31 W TAX ACCOUNT NUMBER 094687000 (1023-48)

The assessment of the said property under the said certificate issued was in the name of

DONALD REED

Unless said certificate shall be redeemed according to law the property described therein will be sold to the highest bidder at public auction at 9:00 A.M. on the first Wednesday in the month of October, which is the 4th day of October 2023.

Dated this 17th day of August 2023

In accordance with the AMERICANS WITH DISABILITIES ACT, if you are a person with a disability who needs special accommodation in order to participate in this proceeding you are entitled to the provision of certain assistance. Please contact Emily Hogg nol later than seven days prior to the proceeding at Escambia County Government Complex, 221 Patafox Place Ste 110, Pensacola FL 32502 Telephone: 850-595-3793.

PAM CHILDERS CLERK OF THE CIRCUIT COURT ESCAMBIA COUNTY, FLORIDA

By: Emily Hogg Deputy Clerk

4WR8/30-9/20TD

Before the undersigned authority personally appeared <u>Malcolm Ballinger</u> who under oath says that he is the Legal Administrator and Publisher of The Summation Weekly Newspaper published at Pensacola in Escambia & Santa Rosa County, Florida; that the attached copy of the advertisement, being a notice in the matter of **2021-TD-04216** in the Escambia County Court was published in said newspaper in and was printed and released on August 30, 2023; September 6, 2023; September 13, 2023; and September 20, 2023.

Affiant further says that the said Summation Weekly is a newspaper published at Pensacola, in said Escambia & Santa Rosa Counties, Florida, and that the said newspaper has heretofore been continuously published in said Escambia & Santa Rosa Counties, Florida each week and has been entered as second class mail matter at the post office in Pensacola, in said Escambia County, Florida, for a period of one year next preceding the first publication of the attached copy of advertisement; and affiant further says that he has neither paid nor promised any person, firm or corporation any discount, rebate, commission or refund for the purpose of securing this advertisement for publication of the said newspaper.

MALCOLM BALLINGER, PUBLISHER FOR THE SUMMATION WEEKLY

STATE OF FLORIDA COUNTY OF ESCAMBIA

Х

The foregoing instrument was acknowledged before me by means of <u>N physical presence or [] online</u> <u>notarization</u>, this 25th day of September, 2023, by MALCOLM BALLINGER, who is personally known to me.

, NOTARY PUBLIC



Brooklyn Faith Coales Notary Public State of Florida Comm# HH053675 Expires 10/14/2024

PAM CHILDERS CLERK OF THE CIRCUIT COU ARCHIVES AND RECORDS CHILDSUPPORT CIRCUIT CIVIL CIRCUIT CRIMINAL COUNTY CIVIL COUNTY CRIMINAL		A THE STATE	BRANCH OFFICES ARCHIVES AND RECORDS JUVENILE DIVISION CENTURY
DOMESTIC RELATIONS FAMILY LAW JURY ASSEMBLY JUVENILE MENTAL HEALTH MIS		DUNTY OF ESCAMBIA OFFICE OF THE	CLERK TO THE BOARD OF COUNTY COMMISSIONERS OFFICIAL RECORDS COUNTY TREASURY AUDITOR
OPERATIONAL SERVICES PROBATE	CLERK	OF THE CIRCUIT COURT	
Payor: DONALD F	REED JR 1215 N 7T	H AVE PENSACOLA FL 32503	Date 10/3/2023
Clerk's Check #	116521	H AVE PENSACOLA FL 32503 Clerk's Total Tax Collector's Total	Date 10/3/2023 \$407/04 \$ 3,7 \$3,256.73
-		Clerk's Total Tax Collector's Total	\$497.04 \$ 3,7
Clerk's Check #	116521	Clerk's Total	\$49704 \$ 3,7 \$3,256.73
Clerk's Check #	116521	Clerk's Total Tax Collector's Total Postage	\$497/04 \$\$ 3,7 \$3,256.73 \$36.05
Clerk's Check #	116521	Clerk's Total Tax Collector's Total Postage Researcher Copies	\$407.04 \$ 3,7 \$3,256.73 \$36.05 \$0.00
Clerk's Check #	116521	Clerk's Total Tax Collector's Total Postage Researcher Copies Recording	\$407/04 \$5 3,7 \$3,256.73 \$36.05 \$0.00 \$10.00
Clerk's Check #	116521	Clerk's Total Tax Collector's Total Postage Researcher Copies Recording Prep Fee	\$497.04 \$ 3,= \$3,256.73 \$36.05 \$0.00 \$10.00 \$7.00 \$3,806.82 \$ 3830.777

PAM CHILDERS CLERK OF THE CIRCUIT COURT ARCHIVES AND RECORDS CHILDSUPPORT CIRCUIT CIVIL CIRCUIT CRIMINAL COUNTY CRIMINAL DOMESTIC RELATIONS FAMILY LAW JURY ASSEMBLY JUVENILE MENTAL HEALTH MIS OPERATIONAL SERVICES PROBATE TRAFFIC	COUNTY OF I OFFICE C CLERK OF THE C	F THE	BRANCH OFFICES ARCHIVES AND RECORDS JUVENILE DIVISION CENTURY CLERK TO THE BOARD OF COUNTY COMMISSIONERS OFFICIAL RECORDS COUNTY TREASURY AUDITOR
•	Case # 2021 TD 00 Redeemed Date 10		
Name DONALD REI		• •	2503
Clerk's Total = TAXDEED	kan na manana kan kan kan kan kan kan kan kan ka	\$497/04 \$3-	717.72
Due Tax Collector = TAXDEED		\$3,256.73	
Postage = TD2		\$36.05	، مى مى م
ResearcherCopies = TD6		\$0.00	
Release TDA Notice (Recording) = RECO	DRD2	\$10.00	
Release TDA Notice (Prep Fee) = TD4		\$7.00	
For Office Use Only			
Date Docket Desc A	mount Owed	Amount Due	Payee Name
	FINANCIAL SUM	MARY	
No Information Available - See Docket	S	an a	an ya ana ana ana ana ana ana ana ana an

Search Property S	heet 🗎 Lien Holder's 🕄 Sold To 🗷 Redeer	m 🖹 Forms 🐺 Courtview 🔻 Benchmark	
PAM CHILDERS CLERK OF THE CIRCUIT COURT ESCAMBIA COUNTY, FLORIDA Tax Deed - Redemption Calculator Account: 094687000 Certificate Number: 004216 of 2021			
Redemption No V	Application Date 4/17/2023	Interest Rate 18%	
	Final Redemption Payment ESTIMATED	Redemption Overpayment ACTUAL	
	Auction Date 10/4/2023	Redemption Date 10/3/2023	
Months	6	6	
Tax Collector	\$2,976.36	\$2,976.36	
Tax Collector Interest	\$267.87	\$267.87	
Tax Collector Fee	\$12.50	\$12.50	
Total Tax Collector	\$3,256.73	\$3,256.73	
Record TDA Notice	\$17.00	\$17.00	
Clerk Fee	\$119.00	\$119.00	
Sheriff Fee	\$120.00	\$120.00	
Legal Advertisement	\$200.00	\$200.00	
App. Fee Interest	\$41.04	\$41.04	
Total Clerk	\$497.04	\$497.04 CH	
Release TDA Notice (Recording)	\$10.00	\$10.00	
Release TDA Notice (Prep Fee)	\$7.00	\$7.00	
Postage	\$36.05	\$36.05	
Researcher Copies	\$0.00	\$0.00	
Total Redemption Amount	\$3,806.82	\$3,806.82	
	Repayment Overpayment Refund Amount	\$0.00	
Book/Page	8973	1215	

· · · ·

PAM CHILDERS CLERK OF THE CIRCUIT COURT ARCHIVES AND RECORDS CHILDSUPPORT CIRCUIT CIVIL CIRCUIT CRIMINAL COUNTY CIVIL COUNTY CRIMINAL DOMESTIC RELATIONS FAMILY LAW JURY ASSEMBLY JUVENILE MENTAL HEALTH MIS OPERATIONAL SERVICES PROBATE TRAFFIC



COUNTY OF ESCAMBIA OFFICE OF THE CLERK OF THE CIRCUIT COURT

PAM CHILDERS, CLERK OF THE CIRCUIT COURT Tax Certificate Redeemed From Sale Account: 094687000 Certificate Number: 004216 of 2021

Payor: DONALD REED JR 1215 N 7TH AVE PENSACOLA FL 32503

Date 10/3/2023

BRANCH OFFICES

ARCHIVES AND RECORDS

JUVENILE DIVISION

CENTURY

CLERK TO THE BOARD OF COUNTY COMMISSIONERS

OFFICIAL RECORDS

COUNTY TREASURY

AUDITOR

Clerk's Check #	116521	Clerk's Total	\$497.04 \$ 3,77
Tax Collector Check #	1	Tax Collector's Total	\$3,256.73
	ран и для на област на прода на напазите на на прод ба на рако на поред на поред на поред на поред на поред на 19	Postage	\$36.05
		Researcher Copies	\$0.00
		Recording	\$10.00
an na faran an a		Prep Fee	\$7.00
en andere en	alanan kan kan kan kan kan kan kan kan kan	Total Received	-\$3,806.82
	-	· ·	\$3830.77
		PAM CHILDERS	

Clerk of the Circuit Court **Received By: Deputy Clerk**

Escambia County Government Complex • 221 Palafox Place Ste 110 • PENSACOLA, FLORIDA 32502 (850) 595-3793 • FAX (850) 595-4827 • http://www.clerk.co.escambia.fl.us

PAM CHILDERS CLERK OF THE CIRCUIT COURT ARCHIVES AND RECORDS CHILDSUPPORT CIRCUIT CIVIL CIRCUIT CRIMINAL COUNTY CIVIL COUNTY CRIMINAL DOMESTIC RELATIONS FAMILY LAW JURY ASSEMBLY JUVENILE MENTAL HEALTH MIS OPERATIONAL SERVICES PROBATE TRAFFIC	COUNTY OF E OFFICE O CLERK OF THE CI	F THE	BRANCH OFFICES ARCHIVES AND RECORDS JUVENILE DIVISION CENTURY CLERK TO THE BOARD OF COUNTY COMMISSIONERS OFFICIAL RECORDS COUNTY TREASURY AUDITOR
	Case # 2021 TD 00	-,	
Name DONALD R	Redeemed Date 10, EED JR 1215 N 7TH A		L 32503
Clerk's Total = TAXDEED		\$497/04 \$ 2	5717.72
Due Tax Collector = TAXDEED		\$3,256.73	
Postage = TD2		\$36.05	
ResearcherCopies = TD6		\$0.00	
Release TDA Notice (Recording) = REC	CORD2	\$10.00	
Release TDA Notice (Prep Fee) = TD4		\$7.00	
For Office Use Only			
Date Docket Desc	Amount Owed	Amount Du	ie Payee Name
FINANCIAL SUMMARY No Information Available - See Dockets			

.

🖆 Search Property 🗲 Property S	iheet 🛋 Lien Holder's 🖞 Sold To 🗷 Redeen	n 🖃 Forms 🔻 Courtview 🔻 Benchmark	
PAM CHILDERS CLERK OF THE CIRCUIT COURT ESCAMBIA COUNTY, FLORIDA Tax Deed - Redemption Calculator Account: 094687000 Certificate Number: 004216 of 2021			
Redemption No V	Application Date 4/17/2023	Interest Rate 18%	
	Final Redemption Payment ESTIMATED	Redemption Overpayment ACTUAL	
	Auction Date 10/4/2023	Redemption Date 10/3/2023	
Months	6	6	
Tax Collector	\$2,976.36	\$2,976.36	
Tax Collector Interest	\$267.87	\$267.87	
Tax Collector Fee	\$12.50	\$12.50	
Total Tax Collector	\$3,256.73	\$3,256.73	
Record TDA Notice	\$17.00	\$17.00	
Clerk Fee	\$119.00	\$119.00	
Sheriff Fee	\$120.00	\$120.00	
Legal Advertisement	\$200.00	\$200.00	
App. Fee Interest	\$41.04	\$41.04	
Total Clerk	\$497.04	\$497.04 CH	
Release TDA Notice (Recording)	\$10.00	\$10.00	
Release TDA Notice (Prep Fee)	\$7.00	\$7.00	
Postage	\$36.05	\$36.05	
Researcher Copies	\$0.00	\$0.00	
Total Redemption Amount	\$3,806.82	\$3,806.82	
	Repayment Overpayment Refund Amount	\$0.00	
Book/Page	8973	1215	

Pam Childers CLERK OF THE CIRCUIT COURT ESCAMBIA COUNTY FLORIDA INST# 2023080421 10/3/2023 4:58 PM OFF REC BK: 9050 PG: 485 Doc Type: RTD

RELEASE OF NOTICE OF APPLICATION FOR TAX DEED

Pursuant to § 197.502(5)(c), Florida Statutes, the Escambia County Clerk of Court fully releases the Notice of Tax Deed Application recorded at Official Records Book 8973, Page 1215, of Escambia County, for the tax certificate, tax deed, and property described below:

Tax Certificate No. Certificate No. 04216, issued the 1st day of June, A.D., 2021

TAX ACCOUNT NUMBER: 094687000 (1023-48)

DESCRIPTION OF PROPERTY:

BEG AT SE COR OF NW 1/4 OF SEC W ALG S LI 1704 5/10 FT N 090 DEG RT 315 FT TO S R/W LI OF ORA DR E ALG R/W 557 5/10 FT N 90 DEG TO LEFT 275 FT 89 DEG 24 MIN E 1140 8/10 FT TO E LI OF NW 1/4 S ALG E LI 590 FT TO POB OR 2594 P 705 OR 7281 P 1762 LESS OR 2630 P 531 BROWN LESS OR 2843 P 729 BROWN

SECTION 29, TOWNSHIP 2 S, RANGE 31 W

NAME IN WHICH ASSESSED: DONALD REED

Dated this 3rd day of October 2023.



PAM CHILDERS CLERK OF THE CIRCUIT COURT ESCAMBIA COUNTY, FLORIDA