

CERTIFICATION OF TAX DEED APPLICATION

Sections 197.502 and 197.542, Florida Statutes

0424-22

Part 1: Tax Deed	Application	Information						
Applicant Name Applicant Address	JUAN C CAPOTE MIKON FINANCIAL SERVICES, INC. AND OCEAN BANK 780 NW 42 AVE #300 MIAMI, FL 33126			Application date		Sep 19, 2023		
Property description	CLAPPER SHAWN				Certif	icate #	2021 / 623	
	9531 LINK CI 02-1956-000 BEG AT NE C SEC 1974 FT	9531 LINK CIR		MENT AT NW			06/01/2021	
Part 2: Certificat	es Owned by	Applicant an	d Filed wi	th Tax Deed	Applie	ation	· .	
Column 1 Certificate Numbe		Column 2 Certificate Sale	1	olumn 3 unt of Certificate		Column 4 Interest	Column 5: Total (Column 3 + Column 4)	
# 2021/623		6/01/2021	Face Ano	905.51		45.28	950.79	
					1	→Part 2: Total*	950.79	
Part 3: Other Ce	rtificates Rec	leemed by Ap	plicant (O	ther than Co	unty)			
Column 1 Certificate Number	Column 2 Date of Oth Certificate S	er Face A	umn 3 Amount of Certificate	Column 4 Tax Collector's I	Fee	Column 5 Interest	Total (Column 3 + Column 4 + Column 5)	
# 2022/700	06/01/202	22	433.03		6.25	21.65	460.93	
		1				Part 3: Total*	460.93	
Part 4: Tax Coll	ector Certifie	d Amounts (L	ines 1-7)	42 				
1. Cost of all cert	ificates in appli	cant's possessio	on and other			l by applicant f Parts 2 + 3 above)	1,411.72	
2. Delinquent tax	es paid by the	applicant					0.00	
3. Current taxes	paid by the app	licant				<u></u>	0.00	
4. Property inform	nation report fe	e					200.00	
5. Tax deed appl	-			<u></u>			175.00	
6. Interest accrue		tor under s.197.	542, F.S. (s	ee Tax Collecto	or Instru	uctions, page 2)	0.00	
7.		····				al Paid (Lines 1-6)	1,786.72	
I certify the above i have been paid, an					y inforr	nation report fee, ar	nd tax collector's fees	
Q.	. //					Escambia, Florid	a	
Sign here:	- 1/all				Date _	September_27th	, 2023	
Sign	ature, Tax Collector	-				ee Instructions on Par		

Send this certification to the Clerk of Court by 10 days after the date signed. See Instructions on Page 2

	Page 2 of 2
Part 5: Clerk of Court Certified Amounts (Lines 8-14)	
8. Processing tax deed fee	
9. Certified or registered mail charge	
10. Clerk of Court advertising, notice for newspaper, and electr	ronic auction fees
11. Recording fee for certificate of notice	
12. Sheriff's fees	
13. Interest (see Clerk of Court Instructions, page 2)	
14.	Total Paid (Lines 8-13)
Plus one-half of the assessed value of homestead property 15. F.S.	<i>r</i> , if applicable under s. 197.502(6)(c),
16. Statutory opening bid (total of Lines 7, 14, 15, and 16 if app	plicable)
Sign here: Signature, Clerk of Court or Designee	Date of sale <u>04/03/2024</u> + 6.75
INSTRU	JCTIONS 2 0.05
Tax Collector (complete Parts 1-4)	The tax collector's interest for redemption at the time of the tax deed
Part 2: Certificates Owned by Applicant and Filed with Tax Deed Application Enter the Face Amount of Certificate in Column 3 and the Interest in Column 4 for each certificate number. Add Columns 3 and 4 and enter he amount in Column 5. Part 3: Other Certificates Redeemed by Applicant (Other than County)	 application is a cost of redemption, which encompasses various percentages of interest on certificates and omitted or delinquent taxes under Section 197.502, F.S. This interest is calculated before the tax collector calculates the interest in Section 197.542, F.S. Attach certified statement of names and addresses of persons who must be notified before the sale of the property. Send this form and any required attachments to the Clerk of Court within 10 days after it is signed.
rotal. Add the amounts in Columns 3, 4 and 5	Clerk of Court (complete Part 5)
Part 4: Tax Collector Certified Amounts (Lines 1-7)	
ine 1, enter the total of Part 2 plus the total of Part 3 above.	Line 13: Interest is calculated at the rate of 1.5 percent per month starting from the first day of the month after the month of certification of this form through the last day of the month in which the sale will be held
otal Paid, Line 7: Add the amounts of Lines 1-6	Multiply the calculated rate by the total of Line 7, minus Line 6, plus Lines 8 through 12. Enter the amount on Line 13.
Line 6, Interest accrued by tax collector. Calculate the 1.5 percent interest accrued from the month after the date of application through the month this form is certified to the clerk. Enter the amount to be certified to the clerk on Line 6. The interest calculated by the tax collector stops before the interest calculated by the clerk begins. See Section 197.542,	Line 14: Enter the total of Lines 8-13. Complete Lines 15-18, if applicable.

BEG AT NE COR OF SEC N 74 DEG W ALG N LI OF SEC 1974 FT TO A CONCRETE MONUMENT AT NW COR OF ELLYSON FIELD CONTINUE N 74 DEG W 238 98/100 FT S 16 DEG W 93 3/10 FT FOR POB CONTINUE S 16 DEG W 306 7/10 FT N 74 DEG W 209 1/10 FT N 18 DEG 52 MIN E 306 79/100 FT ELY TO POB OR 6670 P 1385/1388 LESS OR 5474 P 1917 ZERCHER

F.S., and Rule 12D-13.060(3), Florida Administrative Code.

APPLICATION FOR TAX DEED

Section 197.502, Florida Statutes

To: Tax Collector of ESCAMBIA COUNTY ____, Florida

I, JUAN C CAPOTE MIKON FINANCIAL SERVICES, INC. AND OCEAN BANK 780 NW 42 AVE #300 MIAMI, FL 33126,

hold the listed tax certificate and hereby surrender the same to the Tax Collector and make tax deed application thereon:

Account Number	Certificate No.	Date	Legal Description
02-1956-000	2021/623	06-01-2021	BEG AT NE COR OF SEC N 74 DEG W ALG N LI OF SEC 1974 FT TO A CONCRETE MONUMENT AT NW COR OF ELLYSON FIELD CONTINUE N 74 DEG W 238 98/100 FT S 16 DEG W 93 3/10 FT FOR POB CONTINUE S 16 DEG W 306 7/10 FT N 74 DEG W 209 1/10 FT N 18 DEG 52 MIN E 306 79/100 FT ELY TO POB OR 6670 P 1385/1388 LESS OR 5474 P 1917 ZERCHER

I agree to:

- pay any current taxes, if due and
- redeem all outstanding tax certificates plus interest not in my possession, and
- pay all delinquent and omitted taxes, plus interest covering the property.
- pay all Tax Collector's fees, property information report costs, Clerk of the Court costs, charges and fees, and Sheriff's costs, if applicable.

Attached is the tax sale certificate on which this application is based and all other certificates of the same legal description which are in my possession.

Electronic signature on file JUAN C CAPOTE MIKON FINANCIAL SERVICES, INC. AND OCEAN BANK 780 NW 42 AVE #300 MIAMI, FL 33126

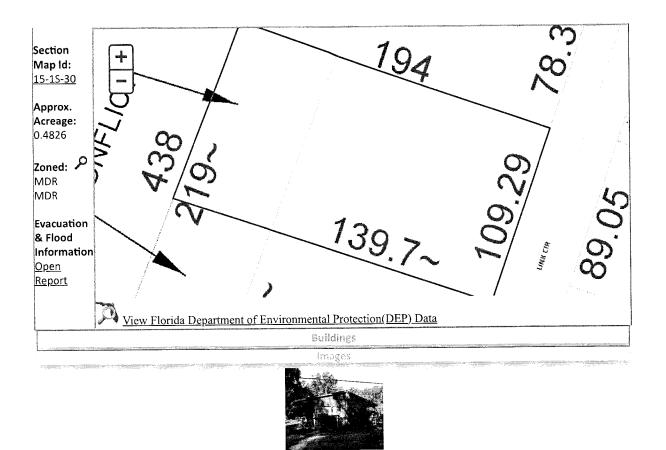
09-19-2023 Application Date

Applicant's signature

A DELET

Chris Jones Escambia County Property Appraiser

Real Estate Search Tangib			ble Prop	erty Search	Sa	le List		
🍬 Nav. Moc	de 🔘 Account	t OParcel ID	<u>₿</u>	<u>ack</u>			Printer Frie	ndly Version
Tax Inquiry lin	15153021040 021956000 CLAPPER SHA 9511 LINK CII PENSACOLA, 9531 LINK CII	AWN R FL 32514 R 32514 IDENTIAL - IMI TU Juiry Window Scott Lunsford		Assessm Year 2023 2022 2021 Fil	Land \$25,440 \$25,440 \$25,440 \$25,440	Imprv \$1 \$1 1 Disclaime Tax Estimat Homestead E	tor Exemption (<u>Cap Val</u> \$25,441 \$25,441 \$25,441
01/13/2021 12/17/2010 12/16/2010 12/09/2010 03/2005 09/2003 01/1971 Official Record Escambia Co	Ū.	\$100 OT \$100 QC \$100 WD \$500 WD		None Legal D BEG AT 1974 F ELLYSO Extra F		EC N 74 DEG V RETE MONUMI		
Comptroller Parcel Inform	nation			<u></u>			Launch Int	eractive Ma



The primary use of the assessment data is for the preparation of the current year tax roll. No responsibility or liability is assumed for inaccuracies or errors.

1/25/2010 12:00:00 AM

Last Updated:10/02/2023 (tc.150534)

Pam Childers CLERK OF THE CIRCUIT COURT ESCAMBIA COUNTY FLORIDA INST# 2023080022 10/2/2023 3:49 PM OFF REC BK: 9049 PG: 1117 Doc Type: TDN

NOTICE OF APPLICATION FOR TAX DEED

NOTICE IS HEREBY GIVEN, That MIKON FINANCIAL SERVICES INC AND OCEAN BANK holder of Tax Certificate No. 00623, issued the 1st day of June, A.D., 2021 has filed same in my office and has made application for a tax deed to be issued thereon. Said certificate embraces the following described property in the County of Escambia, State of Florida, to wit:

BEG AT NE COR OF SEC N 74 DEG W ALG N LI OF SEC 1974 FT TO A CONCRETE MONUMENT AT NW COR OF ELLYSON FIELD CONTINUE N 74 DEG W 238 98/100 FT S 16 DEG W 93 3/10 FT FOR POB CONTINUE S 16 DEG W 306 7/10 FT N 74 DEG W 209 1/10 FT N 18 DEG 52 MIN E 306 79/100 FT ELY TO POB OR 6670 P 1385/1388 LESS OR 5474 P 1917 ZERCHER

SECTION 15, TOWNSHIP 1 S, RANGE 30 W

TAX ACCOUNT NUMBER 021956000 (0424-22)

The assessment of the said property under the said certificate issued was in the name of

SHAWN CLAPPER

Unless said certificate shall be redeemed according to law, the property described therein will be sold to the highest bidder at public auction at 9:00 A.M. on the **first** Wednesday in the month of April, which is the **3rd** day of April 2024.

Dated this 2nd day of October 2023.

In accordance with the AMERICANS WITH DISABILITIES ACT, if you are a person with a disability who needs special accommodation in order to participate in this proceeding you are entitled to the provision of certain assistance. Please contact Emily Hogg not later than seven days prior to the proceeding at Escambia County Government Complex, 221 Palafox Place Ste 110, Pensacola FL 32502. Telephone: 850-595-3793.



PAM CHILDERS CLERK OF THE CIRCUIT COURT ESCAMBIA COUNTY, FLORIDA

By: Emily Hogg Deputy Clerk



PROPERTY INFORMATION REPORT

3050 Concho Drive, Pensacola, Florida 32507 | Phone: 850-466-3077

THE ATTACHED REPORT IS ISSUED TO:

SCOTT LUNSFORD, ESCAMBIA COUNTY TAX COLLECTOR

 TAX ACCOUNT #:
 02-1956-000
 CERTIFICATE #:
 2021-623

THIS REPORT IS NOT TITLE INSURANCE. THE LIABILITY FOR ERRORS OR OMISSIONS IN THIS REPORT IS LIMITED TO THE PERSON(S) EXPRESSLY IDENTIFIED BY NAME IN THE PROPERTY INFORMATION REPORT AS THE RECIPIENT(S) OF THE PROPERTY INFORMATION REPORT.

The attached Report prepared in accordance with the instructions given by the user named above includes a listing of the owner(s) of record of the land described herein together with current and delinquent ad valorem tax information and a listing and copies of all open or unsatisfied leases, mortgages, judgments and encumbrances recorded in the Official Record Books of Escambia County, Florida that appear to encumber the title to said land as listed on page 2 herein. It is the responsibility of the party named above to verify receipt of each document listed. If a copy of any document listed is not received, the office issuing this Report must be contacted immediately.

This Report is subject to: Current year taxes; taxes and assessments due now or in subsequent years; oil, gas, and mineral or any subsurface rights of any kind or nature; easements, restrictions and covenants of record; encroachments, overlaps, boundary line disputes, and any other matters that would be disclosed by an accurate survey and inspection of the premises.

This Report does not insure or guarantee the validity or sufficiency of any document attached, nor is it to be considered a title insurance policy, an opinion of title, a guarantee of title, or as any other form of guarantee or warranty of title.

Use of the term "Report" herein refers to the Property Information Report and the documents attached hereto.

Period Searched: January 16, 2004 to and including January 16, 2024 Abstractor: Cody Campbell

BY

Malphel

Michael A. Campbell, As President Dated: January 19, 2024

PROPERTY INFORMATION REPORT CONTINUATION PAGE

January 19, 2024 Tax Account #: **02-1956-000**

1. The Grantee(s) of the last deed(s) of record is/are: SHAWN H. CLAPPER AKA SHAWN CLAPPER AND JESSICA BARKER

By Virtue of Order of Summary Administration recorded 1/14/2021 in OR 8443/1417, together with Quit Claim Deed recorded 8/26/2022 in OR 8847/1486, and Amended Order of Summary Administration recorded 6/30/2023 in OR 9001/374

ABSTRACTOR'S NOTE: THERE APPEARS TO BE A DISCREPANCY/OVERLAP WITH AN ADJACENT PROPERTY ACCORDING TO APPRAISER'S RECORDS, SO WE HAVE NOTIFIED THE RECORD OWNER HEREIN. ALSO, QCD IN OR 8847/1486 APPEARS TO ONLY BE ACKNOWLEDGED AS TO JESSICA BARKER'S APPEARANCE.

- 2. The land covered by this Report is: See Attached Exhibit "A"
- **3.** The following unsatisfied mortgages, liens, and judgments affecting the land covered by this Report appear of record:
 - a. Code Enforcement Lien in favor of Escambia County recorded 8/29/2017 OR 7768/843, together with Cost Order recorded 4/30/2021 OR 8520/1060
 - b. Code Enforcement Lien in favor of Escambia County recorded 10/11/2022 OR 8872/1444
 - c. Judgment in favor of Escambia County recorded 10/26/2005 OR 5761/1567
- 4. Taxes:

Taxes for the year(s) 2020 - 2022 are delinquent. Tax Account #: 02-1956-000 Assessed Value: \$25,441.00 Exemptions: NONE

5. We find the following HOA names in our search (if a condominium, the condo docs book and page are included for your review): **NONE**

Payment of any special liens/assessments imposed by City, County, and/or State.

Note: Escambia County and/or local municipalities may impose special liens/assessments. These liens/assessments are not discovered in a title search or shown above. These special assessments typically create a lien on real property. The entity that governs subject property must be contacted to verify payment status.

PERDIDO TITLE & ABSTRACT, INC. PROPERTY INFORMATION REPORT 3050 Concho Drive, Pensacola, Florida 32507 | Phone 850-466-3077

Scott Lunsford					
Escambia County Tax Collector					
P.O. Box 1312					
Pensacola, FL 32591					

CERTIFICATION: TITLE SEARCH FOR TDA

TAX DEED SALE DATI	E: APR 3, 2024
TAX ACCOUNT #:	02-1956-000
CERTIFICATE #:	2021-623

In compliance with Section 197.522, Florida Statutes, the following is a list of names and addresses of those persons, firms, and/or agencies having legal interest in or claim against the above-described property. The above-referenced tax sale certificate is being submitted as proper notification of tax deed sale.

YES	NO	
	\boxtimes	Notify City of Pensacola, P.O. Box 12910, 32521
\boxtimes		Notify Escambia County, 190 Governmental Center, 32502
	\boxtimes	Homestead for <u>2023</u> tax year.

SHAWN CLAPPER AKA SHAWN H. CLAPPER AKA SHAWN MARIA HALEY CLAPPER AND JESSICA BARKER AKA JESSICA NICHOL HALEY HANNER 9531 LINK CIR PENSACOLA, FL 32514 SHAWN CLAPPER AKA SHAWN H. CLAPPER AKA SHAWN MARIA HALEY CLAPPER AND JESSICA BARKER AKA JESSICA NICHOL HALEY HANNER 9511 LINK CIR PENSACOLA, FL 32514

SHAWN CLAPPER	SHAWN H. CLAPPER	JESSICA N. HANNER
AND JESSICA BARKER	7355 WYMART RD	2456 GULF BREEZE AVE
3329 JOANNA DR	PENSACOLA, FL 32526	PENSACOLA, FL 32507
PACE, FL 32571		

ESCAMBIA COUNTY CODE ENFORCEMENT 3363 W PARK PL PENSACOLA, FL 32505 REGIONS BANK, TRUSTEE OF LEON B. JONES, JR. REVOCABLE TRUST P.O. BOX 2527 MOBILE, AL 36622-0001

Certified and delivered to Escambia County Tax Collector, this 19th day of January, 2024

PERDIDO TITLE & ABSTRACT, INC.

Maly k V

BY: Michael A. Campbell, As It's President

NOTE: The above listed addresses are based upon current information available, but addresses are not guaranteed to be true or correct.

PROPERTY INFORMATION REPORT

January 19, 2024 Tax Account #:02-1956-000

LEGAL DESCRIPTION EXHIBIT "A"

BEG AT NE COR OF SEC N 74 DEG W ALG N LI OF SEC 1974 FT TO A CONCRETE MONUMENT AT NW COR OF ELLYSON FIELD CONTINUE N 74 DEG W 238 98/100 FT S 16 DEG W 93 3/10 FT FOR POB CONTINUE S 16 DEG W 306 7/10 FT N 74 DEG W 209 1/10 FT N 18 DEG 52 MIN E 306 79/100 FT ELY TO POB OR 8847 P 1486 LESS OR 5474 P 1917 ZERCHER

SECTION 15, TOWNSHIP 1 S, RANGE 30 W

TAX ACCOUNT NUMBER 02-1956-000(0424-22)

ABSTRACTOR'S NOTE: WE CAN NOT CERTIFY LEGAL AS WRITTEN ON TAX ROLL WITHOUT A CURRENT SURVEY. Recorded in Public Records 12/21/2010 at 02:48 PM OR Book 6670 Page 1388, Instrument #2010082569, Ernie Lee Magaha Clerk of the Circuit Court Escambia County, FL Recording \$27.00 Deed Stamps \$0.70

THIS INSTRUMENT PREPARED BY: Partnership Title Company, LLC 1015 North 12th Avenue Pensacola, FL 32501

FILE NO. 10FL-831

Rec Fee Deed St. Total	\$ 18.50 .70 \$ XXXXXXXXX 19.20	WARRANTY DEED TAX ID # <u>15-1S-30-2104-000-011</u>
------------------------------	------------------------------------------	--------------------------------------------------------

STATE OF FLORIDA COUNTY OF ESCAMBIA

KNOW ALL MEN BY THESE PRESENTS: That Harry T. Haley a/k/a Harry Thomas Haley, a <u>single</u> man, Shawn Maria Haley Clapper, a <u>married</u> woman, and Jessica Nichol Haley Hanner, a <u>single woman</u>, Grantor*, Address: <u>9511 Link Circle</u> <u>Pensacola, Florida</u> <u>32514</u>, for and in consideration of Ten Dollars (\$10.00) and other good and valuable considerations, the receipt of which is hereby acknowledged, has bargained, sold, conveyed and granted unto: Harry T. Haley, a

_______ man, Grantee*, Address: ______9511 Link Circle______, grantee's heirs, executors,

administrators and assigns forever, the following described property, situate, lying and being in the County of Escambia, State of Florida, to wit:

SEE ATTACHED EXHIBIT "A" FOR LEGAL DESCRIPTION THE ABOVE-DESCRIBED PROPERTY IS NOT THE HOMESTEAD OF GRANTOR HEREIN.

Subject to taxes for current year and to valid easements and restrictions of record affecting the above property, if any, which are not hereby reimposed. Subject also to oil, gas and mineral reservations of record.

Said grantor does fully warrant the title to said land and will defend the same against the lawful claims of all persons whomsoever.

*Wherever used herein, the term "grantee/grantor" shall include the heirs, personal representatives, successors and/or assigns of the respective parties hereto, the use of singular member shall include the plural and the plural the singular, and the use of any gender shall include the genders.

IN WITNESS WHEREOF, grantor has hereunto set grantor's hand and seal on this <u>17th</u> day of <u>December</u>, 20 10.

arry T Haley a/k/a Harry Thomas Haley

micaled Jpley Journ lessica Nichol Haley Hanne

Shawn Maria Haley Clapper

1aus Maria A

Signed, sealed and delivered in the presence of: Witness Sign:

Witness Print Name: Carol D. Fubanks

Witness Sign: an Witness Print Name: Jennifer Gantt

STATE OF FLORIDA COUNTY OF ESCAMBIA

THE FOREGOING INSTRUMENT was acknowledged before me this <u>17th</u> day of <u>December</u>, 20<u>10</u> by Harry T. Haley a/k/a Harry Thomas Haley, a <u>single</u> <u>man</u>, Shawb Maria Haley Clapper, a <u>married</u> woman, and Jessica Nichol Haley Hanner, a <u>married</u> woman, who have produced their drivers licenses as identification, and who did take an oath. <u>single</u>

My Commission expires:

(Notary Seal)

DARIOL D. EUBANKO Nor-Public-State of FL Monuely, Mar. 3, 2012 Nor-No. DD 753497

aly Clepper

Notary Public Serial Number

Exhibit "A"

PARCEL 1 (Also known as Parcel #12):That portion of Section 15, Township 1 South, Range 30 West, Escambia County, Florida, described as follows: commencing at the Northwest corner of Section 15, thence North 74 degrees 00 minutes West, along the North line of said Section 15, 1974 feet more or less to a concrete monument at the Northwest corner of Ellyson Field; thence continue North 74 degrees 00 minutes West 232.98 feet , thence South 16 degrees 00 minutes West 93.3 feet for the point of beginning, thence continue South 16 degrees 00 minutes West 109.29 feet, thence North 74 degrees 00 minutes West 199.2 feet, thence North 18 degrees 52 minutes West 109.29 feet, thence south 74 degrees 00 minutes East 194.0 feet to Point of Beginning.

PARCEL 2 (Also known as Parcel #11):Begin at the NE corner of Section 15, North 74 degrees West along North line 1974 feet to the Northwest corner of Ellyson Field. Continue North 74 degrees West 232.98 feet, South 16 degrees West, 202.59 feet for Point of Beginning, continue south 16 degrees West 110.2 feet, North 74 degrees West 204.67 feet, North 18 degrees 52 minutes East 110.2 feet, South 74 degrees East 199.2 feet to Point of Beginning. Being in Section 15, Township 1 South, Range 30 West, Escambia County, Florida. LESS AND EXCEPT that portion of the following lying within the boundaries of the aforementioned: Commence at the Northeast corner of Section 15, Township 1 South, Range 30 West, Escambia County, Florida; thence North 74 degrees 00'00" West along the North line of said Section 15 for a distance of 1974 feet, more or less, to a concrete monument at the Northwest corner of Ellyson Industrial Park (also known as Ellyson Field); thence continue North 74 degrees 00'00" West along said North line for a distance of 232.98 feet to the West right of way line of Line Circle (R/W varies); thence South 16 degrees 00'00" West along said West right of way for a distance of 301.30 feet to the point of beginning. Thence continue South 16 degrees 00'00" West along said West right of way line for a distance of 98.71 feet; thence North 74 degrees 00'00" West for a distance of 209.10 feet to the West line of the parcel described in Official Records Book 5258, page 194, of the Public Records of said County; thence North 18 degrees 52' East for a distance of 98.82 feet; thence South 74 degrees 00'00" East for a distance of 204.24 feet to the point of beginning.

LESS AND EXCEPT any portion of the following lying within the aforementioned Parcel 1 and Parcel 2: The West 59.5 feet of the south 425 feet of property described as follows: Begin 1311 feet East and 1042.83 feet North SW corner of Section 15, Township 1 South, Range 30 West for a Point of Beginning, thence North 984 feet, thence East a right angles along North line of Section, 835 feet, thence Southerly along West line of Ellyson Field 981.24 feet, thence Westerly 835 feet to Point of Beginning.

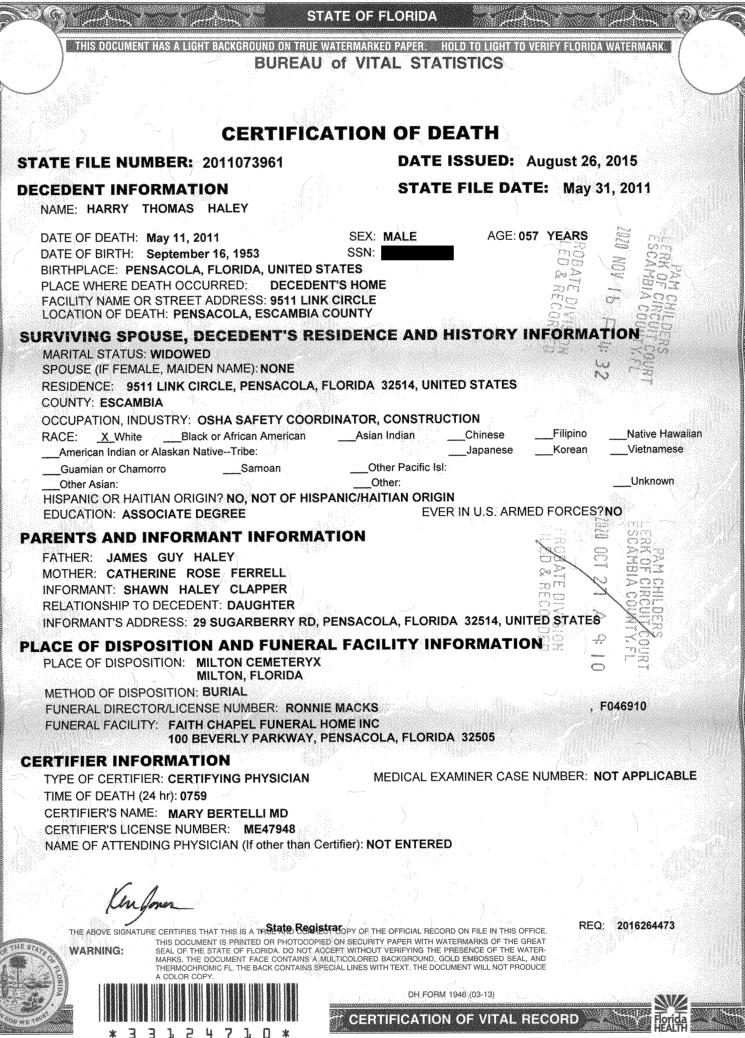
Residential Sales Abutting Roadway Maintenance Disclosure

File No. 10FL-831

ATTENTION: Pursuant to Escambia County Code of Ordinances Chapter 1-29.2, Article V, sellers of residential lots are required to disclose to buyers whether abutting roadways will be maintained by Escambia County, and, if not, what person or entity will be responsible for maintenance. The disclosure must additionally provide that Escambia County does not accept roads for maintenance that have not been built or improved to meet county standards. Escambia County Code of Ordinances Chapter 1-29.2, Article V requires this disclosure be attached along with other attachments to the deed or other method of conveyance required to be made part of the public records of Escambia County, Florida. NOTE: Acceptance for filing of County Employees of this disclosure shall in no way be construed as an acknowledgement by the County of the veracity of any disclosure statement.

Name of Roadway:	Link Circle		
Legal Address of Property:	Link Circle, Pensa	cola, FL 32514	
The County(X) <u>has ac</u>	cepted () <u>has not acc</u>	<u>epted</u> the abutting road	way for maintenance.
This form completed by:	Partnership Title Cor 1015 North 12 th Aver	nue	
	Pensacola, FL 32501	· ()	
As to Seller(s):	len (Witness Sign:	
Seller's Name: Harry T. Hal	ey a/k/a		e: Carol D. Eubanks
Harry Thom	as Haley		
Man Mariadhe	(Cleyopat	Witness Sign:	Stante
Seller's Name: Shawn Mari	a Haley Clapper	Witness Print Nam	e: Jennifer Gantt
Januce Michol 14	aley Kunner		
Seller's Name: Yessica Nich	ol Haley Hanner `	Witness Name:	
U			
As to Buyer(s):	Can	()	153
Buyer's Name: Harry T. Hale	ey /	Witness Name:	Carol D. Eubanks
			Joanth
Buyer's Name:		Witness Name:	Jennifer Gantt
Buyer's Name:		Witness Name:	

THIS FORM APPROVED BY THE ESCAMBIA COUNTY BOARD OF COUNTY COMMISSIONERS Effective 4/15/95



ERASED

H O

VOID

11

ALTERED

0 A

SUMMARY					
	-	[U] BOLES, W		Status: CLOS	ED
		2020 CP 00154 11/16/2020	40 Uniform Case Number: 172020CP001540XXXXX Status Date: 6/21/2023	X	
	se Number:		Total Fees Due: 0.00		
	Agency:		Agency Report #:	Custody Location:	
PARTIES					
τγρε	PARTY N	AME		ATTORNEY	
APPLICANT		SHAWN H			
DECEDENT	HALEY, H				
APPLICANT		JESSICA N			🎉 PRO, SE (Main Attorney)
					······
EVENTS					
DATE		EVENT	JUDGE	LOCATION	RESULT
			Νο Εν	vents on Case	
CASE HISTOR	Y				
CASE NUMBI	ER	CHARGE DES	SCRIPTION CASE STATUS DE	SPOSITION OUTSTAN	DING AMOUNT NEXT EVENT ALERTS
				ditional Cases	
FEES					
:OUNT		CODE	DESCRIPTION	ASSESSMENT PAID	WAIVED BALANCE PAYMENT PLAN / JUDGMENT DUE DATE
		CP51 CP40	SUMMARY ADMINISTRATION LESS THAN \$1,00 REOPEN CASE	00 \$235.00 \$235.00 \$50.00 \$50.00	\$0.00 \$0.00 \$0.00 \$0.00
RECEIPTS					
)ATE			RECEIPT #	APPLIED AMOL	INT
6/7/2023			2023043759	\$50.00	
11/18/2020			2020077265	\$235.00	
CASE DOCKE	тс				
		e			
80		DATE 8/2/2023	ENTRY AMENDED ORDER OF SUMMARY ADMINISTRATION - RECO	RDED (OR 9001 374 / 20230521)	56)
22 🛓					
20 L	Request	6/21/2023	AMENDED ORDER OF SUMMARY ADMINISTRATION		
19	Request	6/19/2023	CONSENT AND WAIVER OF NOTICE - SHAWN CLAPPER (F	ILED BY CASE MANAGER)	
		6/14/2023	SECOND AMENDED PETITION FOR SUMMARY ADMINISTRA	TION (FILED BY CASE MANAGER)	
18					
17		6/7/2023	AMENDED COPY OR PROPOSE ORDER OF SUMMARY		
16 L	Request	6/7/2023	PAYMENT \$50.00 RECEIPT #2023043759		
15 L	Request	6/7/2023	AMENDED CONSENT AND WAIVER TO DPP WITHOUT ADM	INISTRATION BY INTERESED PERS	ON- SHAWN CLAPPER
14	<u> </u>	6/7/2023	AMENDED PETITION FOR SUMMARY ADMINISTRATION		
13		6/7/2023	BOLES, W. JOEL: ASSIGNED		
	Request	1/14/2021	ORDER OF SUMMARY ADMINISTRATION - Recorded (OR.8	443.1417 / 2021004538)	
•		1/14/2021	CASE CLOSED		
12		1/13/2021	ORDER OF SUMMARY ADMINISTRATION		
11					
10		11/18/2020	CLERK'S MEMO - SENT EMAIL TO CASE MANAGER		
9	Request	11/18/2020	PAYMENT \$235.00 RECEIPT #2020077265		
8 L	Request	11/16/2020	COPY OF PROPOSED ORDER OF SUMMARY ADMINISTRATION	ON WITHOUT WILL	
7		11/16/2020	JETHANNER1209@YAHOO.COM; JESSICA.BARKER@ASCEI	VSION.ORG	
r		11/16/2020	EMAIL DESIGNATION.		
U =					
5	Request	11/16/2020	AFFIDAVIT OF HEIRS		
4	<u> </u>	11/16/2020	DEATH CERTIFICATE		
3		11/16/2020	PETITION FOR SUMMARY ADMINISTRATION		
2		11/16/2020	BOLES, W JOEL: ASSIGNED		

DIN	IMAGE	DATE	ENTRY
1		11/16/2020	CASE FILED 11/16/2020 CASE NUMBER 2020 CP 001540
21		1/1/0001	

Recorded in Public Records 1/14/2021 10:30 AM OR Book 8443 Page 1417, Instrument #2021004538, Pam Childers Clerk of the Circuit Court Escambia County, FL

Filing # 119549828 E-Filed 01/13/2021 12:20:52 PM

IN THE CIRCUIT COURT FOR ESCAMBIA

COUNTY, FLORIDA

PROBATE DIVISION U

FILE NO.: 2020 CP 001540

IN RE: ESTATE OF

HARRY T HALEY

Deceased

ORDER OF SUMMARY ADMINISTRATION WITHOUT WILL

This cause came before the Court upon the Petition for Summary Administration of the estate of $\frac{1}{1,201}$, deceased, and the court finding that decedent died on $\frac{1}{1,201}$ at $\frac{1}{1,201}$ at $\frac{1}{1,201}$ that the material allegations of the petition are true and that this estate qualifies for summary administration, it is

ADJURED that there be immediate distribution of the assets of the decedent, subject to this Summary Administration, as follows:

Escambia County Property Appraiser 151S302104000012 - Full Legal Description

BEG AT NE COR OF SEC N 74 DEG W ALG N LI OF SEC 1974 FT TO A CONCRETE MONUMENT AT NW COR OF ELLYSON FIELD CONTINUE N 74 DEG W 238 98/100 FT S 16 DEG W 93 3/10 FT FOR POB CONTINUE S 16 DEG W 306 7/10 FT N 74 DEG W 209 1/10 FT N 18 DEG 52 MIN E 306 79/100 FT ELY TO POB OR 6670 P 1385/1388 LESS OR 5474 P 1917 ZERCHER

1/2 Stawn H. Clapper 7355 Wymart Rd Rensawla Fl 32526 1/2 JESS i Ca Barker 3329 Johnna Dr Rece Fl 3257,

ADJURED FURTHER, that the above-listed beneficiaries shall be entitled to receive and collect the shares of the estate distributed to them and to maintain actions to enforce their rights to the property; and that those holding the property of the decedent, including those in whose name decedent's securities (if any) are registered, are hereby authorized and directed to transfer and turn over such property to the beneficiaries without accountability to anyone else for the property.

ORDERED this _____day of _____, ____

esigned by CIRCUIT COURT MODE W. JOEL BOLES -

Prepared By: Jessica Barker 3329 Joanna Dr Pace, Florida 32571

After Recording Return To: Shawn Clapper 9511 Link Circle Pensacola, Florida 32514

Tax Parcel ID Number: 02-1956-000

Space Above the Line Intentionally Left Blank for Recorder's Use

QUIT CLAIM DEED

State of Florida

Escambia County

KNOW ALL MEN BY THESE PRESENTS, that for and in consideration of the sum of Ten and No/100 Dollars (\$10.00) and other good and valuable consideration in hand paid to the "Grantor(s)" known as:

Shawn Clapper, a single individual, residing at 9511 Link Circle, Pensacola, Florida, 32514.

Jessica Barker, a single individual, residing at 3329 Joanna Dr, Pace, Florida, 32571.

The receipt whereof is hereby witnessed and acknowledged, the undersigned hereby remises, releases and quitclaims unto Shawn Clapper, a single individual, residing at 9511 Link Cir, Pensacola, Florida, 32514 (hereinafter the "Grantee(s)"), all the rights, title, interest, and claim in or to the following described real estate, situated in Escambia County, Florida, to-wit:

Book: 8443, Page: 1417 BEG AT NE COR OF SEC N 74 DEG W ALG N LI OF SEC 1974 FT TO A CONCRETE MONUMENT AT NW COR OF ELLYSON FIELD CONTINUE N... **TO HAVE AND TO HOLD**, all and singular the described property, together with the tenements, hereditaments, and appurtenances belonging, or in anywise appertaining thereto, unto the Grantee(s), and their heirs and assigns forever.

IN WITNESS WHEREOF, the Grantor(s) has executed this Deed as of August 24 2022

Date August 24 2022 Grantor's Signature

Print Name: Shawn Clapper // Address: 9511 Link Circle, Pensacola, Florida, 32514

maBarker _____ Date August 24 2022 Grantor's Signature 🔄 Print Name: Jessica Barker,

Address: 3329 Joanna Dr, Pace, Florida, 32571

Date August 24 2022 Fisith Witness's Signature

Cailya Forsyth 9511 Link Cir, Pensacola, Florida, 32514

_____ Date August 24 2022

Witness's Signature Jennifer Smith 13044 Hwy 87 N, Jay, Florida, 32565

NOTARY ACKNOWLEDGMENT

State of Florida

County of Escambia

The foregoing instrument was acknowledged before me by means of \clubsuit physical presence or \Box online notarization, this \underline{CHT} day of \underline{Lusure} , \underline{susc} , by \underline{CHT} as \underline{CHT} who is personally known to me or who has produced $\underline{Drewere}$, $\underline{ucenset}$ as identification.

(SEAL) Notary Signature

CUTH LUGH DUARDO

Notary Printed Name

Notary Title / Rank: _____/

Notary Serial Number (If Any): 66351310



8/26/22, 9:19 AM

Escambia County Property Appraiser 151S302104000012 - Full Legal Description

BEG AT NE COR OF SEC N 74 DEG W ALG N LI OF SEC 1974 FT TO A CONCRETE MONUMENT AT NW COR OF ELLYSON FIELD CONTINUE N 74 DEG W 238 98/100 FT S 16 DEG W 93 3/10 FT FOR POB CONTINUE S 16 DEG W 306 7/10 FT N 74 DEG W 209 1/10 FT N 18 DEG 52 MIN E 306 79/100 FT ELY TO POB OR 8443 P 1417 LESS OR 5474 P 1917 ZERCHER

Recorded in Public Records 6/30/2023 9:11 AM OR Book 9001 Page 374, Instrument #2023052166, Pam Childers Clerk of the Circuit Court Escambia County, FL

Filing # 175790198 E-Filed 06/21/2023 10:59:00 AM

IN THE CIRCUIT COURT OF THE FIRST JUDICIAL CIRCUIT IN AND FOR ESCAMBIA COUNTY, FLORIDA PROBATE DIVISION

IN RE: ESTATE OF

HARRY T. HALEY,

File No. 2020-CP-1540

Deceased.

Division: U

AMENDED ORDER OF SUMMARY ADMINISTRATION

On the Amended Petition for Summary Administration of the Estate Harry T Haley, deceased, the Court finding that the Decedent died on May 11, 2011; that all interested persons have been served proper notice of the Amended Petition and hearing or have waived notice thereof; that the material allegations of the Amended Petition are true; and that the Decedent's Estate qualifies for summary administration, and an Amended Order of Summary Administration should be entered, it is

ORDERED AND ADJUDGED:

1. There be immediate distribution of the real properties listed and legally described below

to the following heirs:

NameAddressAsset, ShareJessica Barker3329 Joanna Dr., Milton, FL 32571100%

Property Street Address: 9500 Blk Link Circle, Pensacola, FL 32514

BEG AT NE COR OF SEC N 74 DEG W ALG N LI 1974 FT TO NW COR OF ELLYSON FIELD CONT N 74 DEG W 232 98/100 FT S 16 DEG W 202 59/100 FT FOR POB CONT S 16 DEG W 110 2/10 FT N 74 DEG W 204 67/100 FT N 18 DEG 52 MIN E 110 2/10 FT S 74 DEG E 199 2/10 FT TO POB LESS W 59 5/100 FT OF E 424 FT OF N 425 FT OF PROP DESC AS BEG 1311 FT E & 1042 83/100 FT N SW COR OF SEC FOR POB N 984 FT E AT RT ANG ALG N LI OF SEC 835 FT SLY ALG W LI OF ELLYSON FIELD 981 24/100 FT WLY 835 FT TO POB ALSO BEG AT NE COR OF SEC W ALG N LI 1974 FT TO NW COR OF ELLYSON FIELD CONT N 74 DEG W 232 98/100 FT S 16 DEG W 312 79/100 FT FOR POB CONT S 16 DEG W 87 21/100 FT N 74 DEG W 209 1/10 FT N 18 DEG 52 MIN E 87 3/10 FT S 74 DEG E 204 67/100 FT TO POB OR 6670 P 1385/1388 LESS OR 6669 P 1243/1246 WESTFALL

**Property Street Address: 9531 Link Circle, Pensacola, FL 32514 Distributed via prior Order of Summary Administration

BEG AT NE COR OF SEC N 74 DEG W ALG N LI OF SEC 1974 FT TO A CONCRETE MONUMENT AT NW COR OF ELLYSON FIELD CONTINUE N 74 DEG W 238 98/100 FT S 16 DEG W 93 3/10 FT FOR POB CONTINUE S 16 DEG W 306 7/10 FT N 74 DEG W 209 1/10 FT N 18 DEG 52 MIN E 306 79/100 FT ELY TO POB OR 8443 P 1417 OR 8847 P 1486 LESS OR 5474 P 1917 ZERCHER

2. Those to whom specified parts of the Decedent's Estate are assigned by this Order shall

be entitled to receive and collect those assets and to maintain actions to enforce their rights.

Case Name: Harry T. Haley Case Number: 2020-CP-1540

3. Debtors of the Decedent, those holding property of the Decedent, and those with whom securities or other property of the Decedent are registered are authorized and directed to comply with this Order by paying, delivering, or transferring to the beneficiaries specified above the parts of the Decedent's estate distributed to them by this Order, and the persons so paying, delivering, or transferring shall not be accountable to anyone else for the property.

DONE AND ORDERED in Escambia County, Florida.

eSigned by CIRCUIT COURT JUDGE W. on 06/20/2023 15:45:29 rimk49ff JOEL BOLES in 2020 CP 001540

Circuit Judge

Recorded in Public Records 8/29/2017 12:50 PM OR Book 7768 Page 843, Instrument #2017066826, Pam Childers Clerk of the Circuit Court Escambia County, FL Recording \$44.00

Recorded in Public Records 8/29/2017 12:18 PM OR Book 7768 Page 581, Instrument #2017066762, Pam Childers Clerk of the Circuit Court Escambia County, FL Recording \$44.00

THE OFFICE OF ENVIRONMENTAL ENFORCEMENT SPECIAL MAGISTRATE IN AND FOR THE COUNTY OF ESCAMBIA, STATE OF FLORIDA

PETITIONER ESCAMBIA COUNTY FLORIDA,

VS.

CASE NO: CE#17-03-00718 LOCATION: 9531 Link Cir PR# 151S302104000012

Haley, Harry T 7468 Wymart Rd Pensacola, FL 32526 RESPONDENT

ORDER

This CAUSE having come before the Office of Environmental

Enforcement Special Magistrate on the Petition of the Environmental Enforcement Officer for alleged violation of the ordinances of the County of Escambia, State of Florida, and the Special Magistrate having considered the evidence before him in the form of testimony by the Enforcement Officer and the Respondent or representative, thereof, NNM, as well as evidence submitted and after consideration of the appropriate sections of the Escambia County Code of Ordinances, the Special Magistrate finds that a violation of the following Code of Ordinance(s) has occurred and continues

42-196 (a) Nuisance Conditions 42-196 (b) Trash and Debris 42-196 (c) Inoperable Vehicle(s); Described _____ , red Her twic NOVA

42-196 (d) Overgrowth

CERTIFIED TO BE A TRUE COPY OF THE ORIGINAL ON FREE IN THIS OFFICE. MY HAND AND OFFICIAL SEAL PAN CHILDERS THE CIRCUIT COURT & COMPTROLLER BIA COUNTY, FLORIDA DATE

BK:	7768	PG:	582
-----	------	-----	-----

	30-203 Unsafe Building; Described as Main Structure 🛙 Accessory Building(s)
V	
	$\Box (a) \Box (b) \Box (c) \Box (d) \Box (e) \Box (f) \Box (g) \Box (h) \Box (i) \Box (j) \Box (k) \Box (l) \Box (m) \forall (n) \Box (o)$
	$ \underbrace{\mathbb{M}(p) \Box(q) \Box(r) \Box(s) \Box(t)}_{\mathbb{M}(u)} \underbrace{\mathbb{M}(v) \Box(w)}_{\mathbb{M}(v)} \underbrace{\mathbb{M}(v)}_{\mathbb{M}(v)} \underbrace{\mathbb{M}(v) \Box(z) \Box(aa) \Box(bb)}_{\mathbb{M}(v)} \underbrace{\mathbb{M}(v) \Box(dd)}_{\mathbb{M}(v)} \underbrace{\mathbb{M}(v)}_{\mathbb{M}(v)} \underbrace{\mathbb{M}(v) \Box(v) \Box(w)}_{\mathbb{M}(v)} \underbrace{\mathbb{M}(v) \Box(v) \Box(w)}_{\mathbb{M}(v)} \underbrace{\mathbb{M}(v)}_{\mathbb{M}(v)} \underbrace{\mathbb{M}(v) \Box(v) \Box(w)}_{\mathbb{M}(v)} \underbrace{\mathbb{M}(v)}_{\mathbb{M}(v)} \underbrace{\mathbb{M}(v)} \underbrace{\mathbb{M}(v)}_{\mathbb{M}(v)} \underbrace{\mathbb{M}(v)} \underbrace{\mathbb{M}(v)}_{\mathbb{M}(v)} \underbrace{\mathbb{M}(v)}_{\mathbb{M}(v)} \underbrace{\mathbb{M}(v)}_{\mathbb{M}(v)} \underbrace{\mathbb{M}(v)}_{\mathbb{M}(v)} \underbrace{\mathbb{M}(v)}_{\mathbb{M}(v)} \underbrace{\mathbb{M}(v)} \underbrace{\mathbb{M}(v)}_{\mathbb{M}(v)} \underbrace{\mathbb{M}(v)} \mathbb{$
	94-51 Obstruction of County Right-of-Way (ROW)
	82-171 Mandatory Residential Waste Collection
	82-15 Illegal Burning
	82-5 Littering Prohibited
	LDC Chapter 3 Commercial in residential and non permitted use
	LDC Chapter 2 Article 3 Land Disturbance without permits
	LDC Chapter 5 Article 8 Prohibited Signs, Un-permitted Sign ROW
	LDC Sec 4-7.9 Outdoor Storage Boot, and garding in Urof
	Other
	THEREFORE, The Special Magistrate being otherwise fully advised in
the prem	ises; it is hereby ORDERED that <u>RESPONDENT</u> shall have until $9-2$ (,
	correct the violation and to bring the violation into compliance.

¥

BK: 7768 PG: 583

Corrective action shall include:

- Complete removal of all contributing nuisance conditions; trash, rubbish, overgrowth and legally dispose of. Maintain clean conditions to avoid a repeat violation.
- Remove vehicle. Repair vehicle or store in rear yard behind 6' opaque fencing
- Obtain building permit and restore structure to current building codes or, obtain demolition permit and remove the structure(s), legally disposing of all debris.
- Remove all structures, signs, vehicles, etc. from County ROW; refrain from further obstruction.
- Subscribe for residential waste collection with a legal waste collection service and comply with solid waste disposal methods
- Immediately cease burning and refrain from future burning
- Remove all refuse and dispose of legally and refrain from future littering
- Rezone property and conform to all performance standards or complete
 removal of the commercial or industrial entity
- Obtain necessary permits or cease operations
- Acquire proper permits or remove sign(s)
- Other
- Other _____
- Other ______

 Other ______
- Other

will be assessed a fine of (20, 0) per day, commencing (20, 0), 2017. This daily fine shall continue until this violation is abated and the violation brought into compliance or until as otherwise provided by law. YOU ARE REQUIRED, immediately upon your full correction of this violation(s), to contact the Escambia County Environmental Enforcement Office in writing to request that they immediately inspect the property to make an official determination of whether the violation has been abated and brought into compliance. If the violation is not abated within the specified time period, then the County may elect to take whatever measurers are necessary to abate the violation for you These measurers could include, but are not limited to, DEMOLISHING YOUR STRUCTURE (S), LEGALLY DISPOSING OF ALL CONTRIBUTING CONDITIONS,

If you fail to fully correct the violation within the time required, you

AND TOWING OF DESCRIBED VEHICLE (S). The reasonable cost of such will be assessed against you and will constitute a lien on the property.

Costs in the amount of $\underline{\$ (1)}$ are awarded in favor of Escambia County as the prevailing party against <u>**RESPONDENT.**</u>.

This fine shall be forwarded to the Board of County Commissioners. Under the authority of 162.09(1) F.S. and Sec. 30-34(d) of the Code of Ordinances, the Board of County Commissioners will certify to the Special Magistrate all costs imposed pursuant to this order. All Monies owing hereunder shall constitute a lien on ALL YOUR REAL AND PERSONAL PROPERTY including any property involved herein, which lien can be enforced by foreclosure and as provided by law. BK: 7768 PG: 585 Last Page

You have the right to appeal orders of the Special Magistrate to the Circuit Court of Escambia County. If you wish to appeal, you must give notice of such in writing to both the Environmental Enforcement Division at 3363 W Park Place, Pensacola, Florida 32505 and the Escambia County Circuit Court at the M.C. Blanchard Judicial Building, 190 Governmental Center, Pensacola, Florida 32501, no later than **30 days** from the date of this Order. Failure to timely file a Written Notice of Appeal will waive your rights to appeal.

Jurisdiction is retained to enter such further orders as may be appropriate and necessary.

DONE AND ORDERED at Escambia County, Florida on the _____ day 2017 of Gregory Farrar Special Magistrate Office of Environmental Enforcement

Recorded in Public Records 4/30/2021 2:27 PM OR Book 8520 Page 1060, Instrument #2021047602, Pam Childers Clerk of the Circuit Court Escambia County, FL Recording \$10.00

Recorded in Public Records 4/30/2021 12:23 PM OR Book 8520 Page 860, Instrument #2021047535, Pam Childers Clerk of the Circuit Court Escambia County, FL Recording \$10.00

THE OFFICE OF ENVIRONMENTAL ENFORCEMENT SPECIAL MAGISTRATE IN AND FOR ESCAMBIA COUNTY, FLORIDA

ESCAMBIA COUNTY, FLORIDA

HALEY, HARRY T 7355 WYMART RD PENSACOLA, FL 32526

vs.

Unique Code : BAA-CACABGBCBEEJFA-BCADD-CACBAEHFDF-GFHBI-J Page 1 of

Case No: CE170300718 Location: 9531 LINK CIR PR #: 151S302104000012

Cost Order

THIS CAUSE was brought before the Office of the Environmental Enforcement Special Magistrate

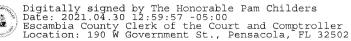
on Petitioner's Certification of Costs, pursuant to the Special Magistrate's Order and the Special

Magistrate having found the Respondent in violation of Escambia County Code of Ordinances.

Escambia County has confirmed that the property has been brought into compliance per the Special Magistrate Order. THEREFORE, the Special Magistrate being otherwise fully advised of the premises; it is hereby ORDERED, pursuant to Section 30-35 of the Escambia County Code of Ordinances, that the following itemized costs shall be added to the fines imposed by the Order of Special Magistrate dated 8/22/2017.

Itemized Cost	
Daily fines	\$22,060.00 \$20.00 Per Day From: <u>09/22/2017</u> To: <u>09/29/2020</u>
Fines	\$0.00 17 060
Court Cost	\$0.00 17,060 \$1,100.00 550.00
County Abatement Fees	\$4,200.00
Administrative Costs	\$0.00
Payments	\$0.00
Tota	1: \$27,360.00 26 810-09
DONE AND ORDERED at Escan	nbia County, Florida on 7 79 207
	Gregory Farrar
	Special Magistrate/

I HEREBY CERTIFY THAT THIS DOCUMENT IS A TRUE AND CORRECT COPY OF AN OFFICIAL RECORD OR DOCUMENT AUTHORIZED BY LAWY TO BE RECORDED OR FILED AND ACTUALLY RECORDED OR FILED IN THE OFFICE OF THE ESCHABIA COLINYL CLERK OF THE CIRCUIT COLURE. THIS DOCUMENT MAY HAVE REDACTIONS AS REQUIRED BY LAW. VISIT HTTPS://WWW.BSCAMBALCERK.COM/E-CERTIFY TO VALIDATE THIS DOCUMENT



Office of Environmental Enforcement

Recorded in Public Records 10/11/2022 9:44 AM OR Book 8872 Page 1444, Instrument #2022101112, Pam Childers Clerk of the Circuit Court Escambia County, FL Recording \$35.50 Recorded in Public Records 10/11/2022 8:41 AM OR Book 8872 Page 1199,

Instrument #2022101045, Pam Childers Clerk of the Circuit Court Escambia County, FL Recording \$35.50

THE OFFICE OF ENVIRONMENTAL ENFORCEMENT SPECIAL MAGISTRATE IN AND FOR THE COUNTY OF ESCAMBIA, STATE OF FLORIDA

PETITIONER ESCAMBIA COUNTY FLORIDA, CASE NO: CE22062421L LOCATION: 9531 LINK CIR PR#: 151S302104000012

VS.

CLAPPER, SHAWN H 1/2 INT 7355 WYMART RD PENSACOLA, FL 32526

RESPONDENT(S)

ORDER

This CAUSE having come before the Office of Environmental Enforcement Special Magistrate on the Petition of the Environmental Enforcement Officer for alleged violation of the ordinances of the County of Escambia, State of Florida, and the Special Magistrate having considered the evidence before him in the form of testimony by the Enforcement Officer and the Respondent(s) or representative thereof, <u>Shawn</u> <u>Clapper</u> as well as evidence submitted, and after consideration of the appropriate sections of the Escambia County Code of Ordinances, the Special Magistrate finds that a violation of the following Code of Ordinances has occurred and continues: LDC. Ch. 4. Art. 7. Sec. 4-7.3 Accessory Uses and Structures (a) General Conditions (1) Subordinate

Sec. 42-196(a) Nuisance - (A) Nuisance

Sec. 42-196(b) Nuisance - (B) Trash and Debris

Sec. 42-196(c) Nuisance - (C) Inoperable Vehicle

Sec. 42-196(d) Nuisance - (D) Overgrowth

Page 1 Of 4

I HEREBY CERTIFY THAT THIS DOCUMENT IS A TRUE AND CORRECT COPY OF AN OFFICIAL RECORD OR DOCUMENT AUTHORIZED BY LAW TO BE RECORDED ON FILED AND ACTUALLY RECORDED OR FILED IN THE OFFICE OF THE ESCAMBLA COUNTY CLERK OF THE CIRCUIT COURT. THIS DOCUMENT MAY HAVE REDACTIONS AS REQUIRED BY LAW. VISIT A THEY TAX BECARDALARCE COT BE GENTER TO VALIDATE THIS DOCUMENT



Digitally signed by The Honorable Pam Childers Date: 2022.10.11 09:23:34 -05:00 Escambia County Clerk of the Court and Comptroller Location: 190 W Government St., Pensacola, FL 32502 THEREFORE, the Special Magistrate, being otherwise fully apprised, finds

as follows:

It is hereby ORDERED that the RESPONDENT(S) shall have until

1/2/2023 to correct the violation(s) and to bring the violation into compliance.

Corrective action shall include:

Gray Acura Sedan, Gray Nissan Maxima or Alitma

Complete removal of all contributing nuisance conditions; trash, rubbish, overgrowth and legally dispose of. maintain clean conditions to avoid a repeat violation.

Obtain building permit and restore structure to current building codes or, obtain demolition permit and remove the structure(s), legally disposing of all debris.

Remove vehicle(s). Repair vehicle(s) or store in rear yard behind 6' opaque fencing.

If Respondent(s) fail to fully correct the violation(s) within the time required, Respondent(s) will be assessed a fine of **\$20.00** per day, commencing **1/3/2023**. This fine shall continue until the violation(s) is/are abated and the violation(s) brought into compliance, or until as otherwise provided by law. **RESPONDENT IS REQUIRED**, immediately upon full correction of the violation(s), to contact the Escambia County Office of Environmental Enforcement in writing to request that the office immediately inspect the property to make an official determination of whether the violation(s) has/have been abated and brought into compliance. If the violation(s) is/are not abated within the specified time period, Escambia County may elect to undertake any necessary measures to abate the violation(s). These measures could include, but are not limited to, **DEMOLISHING NON-COMPLIANT STRUCTURES, LEGALLY DISPOSING OF ALL CONTRIBUTING CONDITIONS, AND TOWING OF DESCRIBED VEHICLE(S).** At the request of Escambia County, the Sheriff shall enforce this order by taking

Page 2 Of 4

reasonable law enforcement action to remove from the premises any unauthorized person interfering with the execution of this order or otherwise refusing to leave after warning. The reasonable cost of such abatement will be assessed against **RESPONDENT(S)** and shall constitute a lien on the property. Pursuant to Escambia County Resolution R2017-132, costs in the amount of **\$235.00** are awarded in favor of Escambia County as the prevailing party against **RESPONDENT(S)**.

This fine shall be forwarded to the Board of County Commissioners of Escambia County. Under the authority of Sec. 162.09, Fla. Stat., as amended, and Sec. 30-35 of the Escambia County Code of Ordinances, as amended, the Board of County Commissioners will certify to the Special Magistrate all costs imposed pursuant to this order. All fees, fines, and costs owing hereunder shall constitute a lien upon **ALL REAL AND PERSONAL PROPERTY OWNED BY RESPONDENT(S)** including property involved herein, which lien can be enforced by foreclosure and as provided by law.

RESPONDENT(S) have the right to appeal the order(s) of the Special Magistrate to the Circuit Court of Escambia County. If RESPONDENT(S) wish(es) to appeal, RESPONDENT(S) must provide notice of such appeal in writing to both the Environmental Enforcement Division at 3363 West Park Place, Pensacola, Florida 32505, and the Escambia County Circuit Court, M.C. Blanchard Judicial Building, 190 W. Government St, Pensacola, Florida, 32502, no later than **30 days** from the date of this order. Failure to timely file a Written Notice of Appeal will constitute a waiver of the right to appeal this order.

Unique Code : BAA-CACABGBCBEEJFA-BCADD-CACCBABAEF-BEBJEG-B Page 3 of

Page 3 Of 4

Jurisdiction is hereby retained to enter such further orders as may be

appropriate and necessary.

DONE AND ORDERED in Escambia County, Florida on this 4th day of

October, 2022.

DeWitt D. Clark Special Magistrate Office of Environmental Enforcement

Page 4 Of 4

Recorded in Public Records 10/26/2005 at 09:22 AM OR Book 5761 Page 1567, Instrument #2005436917, Ernie Lee Magaha Clerk of the Circuit Court Escambia County, FL

IN THE CIRCUIT COURT IN AND FOR ESCAMBLA COUNTY, FLORIDA

JESSICA N HANNER **Petitioner**,

VS

CHANCE L HANNER **Respondent**.

JESSICA N HANNER 2456 GULF BREEZE AVE PENSACOLA FL 32507 2005 OCT 18 P 3: 22 Case No: 2005 DR 000422 FILED & RECORDED

FINAL JUDGMENT FOR FILING FEES AND SERVICE CHARGES

On FEBRUARY 11, 2005, a partial payment plan was entered into by JESSICA

N HANNER requiring monthly payments of certain sums for filing fees and service charges.

Due to JESSICA N HANNER having failed to make full payment,

IT IS ADJUDGED that the Escambia County Clerk of Court, 190 Governmental

Center, Pensacola, Florida 32502 recover from JESSICA N HANNER those remaining unpaid

filing fees and service charges in the sum of \$ 352.50, the amount of which shall bear interest at

the rate prescribed by law (7%) until satisfied.

It is further ORDERED AND ADJUDGED that a lien is hereby created against

all of the property, both real and personal, of JESSICA N HANNER.

FOR WHICH LET EXECUTION ISSUE.

DONE AND ORDERED in open court/chambers in Pensacola, Escambia

County, Florida, this	October 2000.	
	CIRCUIT JUBGE	

Copy to: JESSICA N HANNER Accounting Division

10

PAM CHILDERS CLERK OF THE CIRCUIT COURT ARCHIVES AND RECORDS CHILDSUPPORT CIRCUIT CIVIL CIRCUIT CRIMINAL COUNTY CIVIL COUNTY CIVIL COUNTY CRIMINAL DOMESTIC RELATIONS FAMILY LAW JURY ASSEMBLY JUVENILE MENTAL HEALTH MIS OPERATIONAL SERVICES PROBATE TRAFFIC	COUNTY OF OFFICE CLERK OF THE C	OF THE	BRANCH OFFICES ARCHIVES AND RECORDS JUVENILE DIVISION CENTURY CLERK TO THE BOARD OF COUNTY COMMISSIONERS OFFICIAL RECORDS COUNTY TREASURY AUDITOR	
PAM	CHILDERS, CLERK OF T	HE CIRCUIT COURT		
	Tax Certificate Redeen			
Account: (021956000 Certificate I	Number: 000623 of	2021	
Payor: SHAWN CLAPF	PER 9511 LINK CIR PEN	SACOLA, FL 32514	Date 1/29/2024	
Clerk's Check # 125		Clerk's Total	\$\$03/88 \$7.54	4.69
Tax Collector Check # 1		Tax Collector's Total	\$1,980.58	
		Postage	\$51.80	1
		Researcher Copies	\$0.00	
	·····	Recording	\$10.00	
·····	· · · · · · · · · · · · · · · · · · ·	Prep Fee	\$7.00	
		Total Received		
L	an a the and a second	1	\$2,561.46	
		PAM CHILDERS Clerk of the Circuit of Received By: Deputy Clerk	Counter HDJ8	
Escambia County Governme (850) 595-3793	nt Complex • 221 Palafox Pl 3 • FAX (850) 595-4827 • http			

.

.

.

PAM CHILDERS CLERK OF THE CIRCUIT COURT ARCHIVES AND RECORDS CHILDSUPPORT CIRCUIT CIVIL CIRCUIT CRIMINAL COUNTY CIVIL COUNTY CRIMINAL DOMESTIC RELATIONS FAMILY LAW JURY ASSEMBLY JUVENILE MENTAL HEALTH MIS OPERATIONAL SERVICES PROBATE TRAFFIC	COUNTY OF ES OFFICE OF CLERK OF THE CIR	SCAMBIA THE	BRANCH OFFICES ARCHIVES AND RECORDS JUVENILE DIVISION CENTURY CLERK TO THE BOARD OF COUNTY COMMISSIONERS OFFICIAL RECORDS COUNTY TREASURY AUDITOR	
Case # 2021 TD 000623				
	Redeemed Date 1/29			
Name SHAWN C	LAPPER 9511 LINK CIR	PENSACOLA, FL 325	14	
Clerk's Total = TAXDEED \$503,88 \$2,544,49				
Due Tax Collector = TAXDEED	\$	1,980.58		
Postage = TD2	\$	51.80		
ResearcherCopies = TD6	\$	0.00		
Release TDA Notice (Recording) = RE	CORD2 \$	10.00		
Release TDA Notice (Prep Fee) = TD4	\$	7.00		
• For Office Use Only				
Date Docket Desc	Amount Owed	Amount Due	- Payee Name	
FINANCIAL SUMMARY				
No Information Available - See Dock		na na sana na kana na kana na sana sa kana sa k		

Search Property Property Sheet Lien'Holder's Redeem Forms Courtview Benchmark Redeemed From Sale Property Sheet Lien'Holder's Redeem Forms Courtview Benchmark Feddeemed From Sale PAM CHILDERS CLERK OF THE CIRCUIT COURT ESCAMBIA COUNTY, FLORIDA Tax Deed - Redemption Calculator Count: 021956000 Certificate Number: 000623 of 2021 Count			
Redemption Yes V	Application Date 9/19/2023	Interest Rate 18%	
	Final Redemption Payment ESTIMATED	Redemption Overpayment ACTUAL	
	Auction Date 4/3/2024	Redemption Date 1/29/2024	
Months	7	4	
Tax Collector	\$1,786.72	\$1,786.72	
Tax Collector Interest	\$187.61	\$107.20	
Tax Collector Fee	\$6.25	\$6.25	
Total Tax Collector	\$1,980.58	\$1,900.17	
Record TDA Notice	\$17.00	\$17.00	
Clerk Fee	\$119.00	\$119.00	
Sheriff Fee	\$120.00	\$120.00	
Legal Advertisement	\$200.00	\$200.00	
App. Fee Interest	\$47.88	\$27.36	
Total Clerk	\$503.88	(\$483.36)CH	
Release TDA Notice (Recording)	\$10.00	\$10.00	
Release TDA Notice (Prep Fee)	\$7.00	\$7.00	
Postage	\$51.80	\$0.00	
Researcher Copies	\$0.00	\$0.00	
Total Redemption Amount	\$2,553.26	\$2,400.53	
	Repayment Overpayment Refund Amount	¹ \$152.73	

.

Pam Childers CLERK OF THE CIRCUIT COURT ESCAMBIA COUNTY FLORIDA INST# 2024006801 1/30/2024 9:17 AM OFF REC BK: 9097 PG: 116 Doc Type: RTD

RELEASE OF NOTICE OF APPLICATION FOR TAX DEED

Pursuant to § 197.502(5)(c), Florida Statutes, the Escambia County Clerk of Court fully releases the Notice of Tax Deed Application recorded at Official Records Book 9049, Page 1117, of Escambia County, for the tax certificate, tax deed, and property described below:

Tax Certificate No. Certificate No. 00623, issued the 1st day of June, A.D., 2021

TAX ACCOUNT NUMBER: 021956000 (0424-22)

DESCRIPTION OF PROPERTY:

BEG AT NE COR OF SEC N 74 DEG W ALG N LI OF SEC 1974 FT TO A CONCRETE MONUMENT AT NW COR OF ELLYSON FIELD CONTINUE N 74 DEG W 238 98/100 FT S 16 DEG W 93 3/10 FT FOR POB CONTINUE S 16 DEG W 306 7/10 FT N 74 DEG W 209 1/10 FT N 18 DEG 52 MIN E 306 79/100 FT ELY TO POB OR 6670 P 1385/1388 LESS OR 5474 P 1917 ZERCHER

SECTION 15, TOWNSHIP 1 S, RANGE 30 W

NAME IN WHICH ASSESSED: SHAWN CLAPPER

Dated this 30th day of January 2024.



PAM CHILDERS CLERK OF THE CIRCUIT COURT ESCAMBIA COUNTY, FLORIDA

By: Emily Hogg Deputy Clerk